

# REQUEST FOR PROJECT/PROGRAMME FUNDING FROM THE ADAPTATION FUND

The annexed form should be completed and transmitted to the Adaptation Fund Board Secretariat by email or fax.

Please type in the responses using the template provided. The instructions attached to the form provide guidance to filling out the template.

Please note that a project/programme must be fully prepared (i.e., fully appraised for feasibility) when the request is submitted. The final project/programme document resulting from the appraisal process should be attached to this request for funding.

Complete documentation should be sent to:

The Adaptation Fund Board Secretariat 1818 H Street NW MSN P4-400 Washington, D.C., 20433 U.S.A

Fax: +1 (202) 522-3240/5

Email: afbsec@adaptation-fund.org

# **Table of Contents:**

# Part 1: PROJECT/PROGRAMME INFORMATION

1.	Introduction to the FSM	
	1.1 Geography and Climate	5
	1.2 Political and Legislative	7
	1.3 Demography	8
	1.4 General Economy	9
	1.5 Overview of the Importance of Ecosystems to livelihoods in the FSM	10
	1.6 Overview of the Importance and Value of Fisheries to the FSM	13
2.0	Climate Change Impacts and Changes to the Marine Ecosystems in FSM	20
	2.1 Institutional Arrangements for Climate Change	24
3.0	) Vulnerability Assessment	26
	3.1 National, Local and Community Level Responses to Vulnerability	29
4.(	Climate Change Adaptation Interventions	31
	4.1 Micronesia Conservation Trust and Current Projects	31
	4.2 Partner Agencies	34
	4.3 The Micronesia Challenge	37
	4.4 Importance of Protected Areas Networks to Alleviate Climate Change Stressors	38
	4.5 Progress Towards Protected Areas Networks in the FSM	42
	4.6 Community Based Management and Adaptation Action Planningin the FSM	44

# **5.0 Project/Programme Objectives**

Part 2: PROJECT/PROGRAMME JUSTIFICATION

A. Project Activities	55
Objective 1. Improve Protected area management including r marine ecosystems	near-shore
Objective 2. Capacity building and enforcement of regulations for areas and near-shore fisheries	protected
Objective 3. Community-level adaptive capacity to climate change	<b>;</b>
Objective 4. Improve Knowledge Management for Protected Areas based Solutions	and Eco-
B. Economic, Social and Environmental Benefits	61
C. Cost-effectiveness	71
D. Consistency with Development Strategies	74
E. Consistency with Technical Standards	77
F. Duplication of Project	78
G. Learning and Knowledge Management	84
H. Consultation Process	88
I. Justification for Funding	99
J. Sustainability	100
K. Environmental and Social Impacts	101
Part 3: IMPLEMENTATION ARRANGEMENTS	
A. Project Implementation	106
B. Financial and Project Risk Management	110
C. Environmental and Social Risk Management	112
D. Monitoring and Evaluation	114
E. Project Results Framework	117
F. Alignment with Adaptation Fund Results Framework	127

G. Budget	129
H. Disbursement Schedule	135
Part 4: ENDORSEMENT BY GOVERNMENT	
Appendices	138
Bibliography	138



# PROJECT/PROGRAMME PROPOSAL TO THE ADAPTATION FUND

#### PART I: PROJECT/PROGRAMME INFORMATION

Project/Programme Category: Concept for Small-Sized Project Federated States of Micronesia

Title of Project/Programme: Practical Solutions for Reducing Community

Vulnerability to Climate Change in the Federated States of Micronesia

Type of Implementing Entity: National

Implementing Entity: Micronesia Conservation Trust

Executing Entity/ies: To be determined when preparing the full project proposal: Federated States of Micronesia Office of Environment and Emergency Management and/or the Federated States of Micronesia Department of Resources and

Development

Amount of Financing Requested: \$970,000 (in U.S Dollars Equivalent)

# Part 1: Project / Programme Background and Context:

#### 1. Introduction to the FSM:

## 1.1 Geography and Climate

The Federated States of Micronesia (FSM) is comprised of four states; Yap, Chuuk, Pohnpei, and Kosrae covering the largest and most diverse part of the greater Micronesia region with a total of 607 islands, over 70 of which are inhabited. The islands are spread over a vast region in the Western Pacific, between one degree south and 14 degrees north latitude, and between 135 and 166 degrees east longitude. The distance between the eastern-most State (Kosrae) and the western-most State (Yap) is 1,700 miles (2,700 km). While the total land area of the FSM is only 271 square miles (702 km²), its vast exclusive economic zone (EEZ) covers an area of over one million square miles (2.5 million km²)¹. The vastness of the islands and the distance between them present significant challenges for transportation, communications and at times, implementation of cohesive conservation, environmental and development strategies.

<sup>&</sup>lt;sup>1</sup> FSM Second National Communication under the UN Framework Convention on Climate Change, 2015

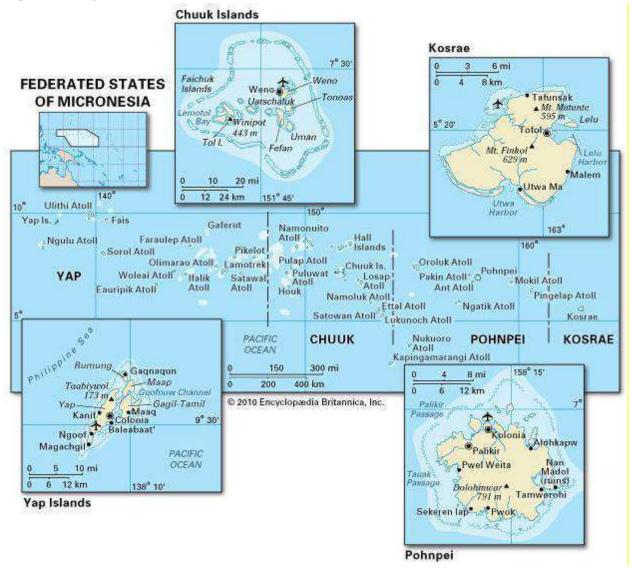


Figure 1: Map of the Federated States of Micronesia<sup>2</sup>

Many of the islands in FSM are extinct shield volcanoes with steep and rugged centers and land elevations that range up to 2,500 feet (760m). These high islands are densely vegetated and eroded while other islands in the archipelago are relatively flat, small and swampy, with low-lying, forested atoll islets, only about six feet above sea level. Mangroves grow around the coastal fringes of many of the islands.

Due to its geographical location extending north of the equator in the Western Pacific, and paired with the strong influence of northeast trade winds, the FSM has a tropical climate with trade winds that prevail from December through April. Periods of weaker winds and doldrums occur from May to November. Rainfall is generally plentiful especially on the high volcanic islands of Kosrae, Pohnpei and Chuuk sometimes exceeding 400

-

<sup>&</sup>lt;sup>2</sup> Encyclopædia Britannica online, Encyclopædia Britannica, inc. (https://media1.britannica.com/eb-media/96/126096-004-C8AC5D46.jpg)

inches (1,016 cm) annually, or up to 22 inches (559 mm) in any one day. The region is affected by storms and typhoons that are generally more severe in the western islands, as well as by periods of drought and excessive rainfall associated with distinct phases of the El Niño – Southern Oscillation (ENSO)<sup>3</sup>.

From May to November the rainfall is extremely high on the volcanic islands of Kosrae, Pohnpei and Chuuk. Yap lies in an area that usually experiences a monsoon climatic pattern, with more frequent periods of drought than the other islands. The climate of Chuuk is hot and humid with an average temperature of 81 0F (27 0C), and minor variation throughout the year. Average annual precipitation is 122 in (3,100 mm), with the months of January to March being drier. Pohnpei is generally hot and humid, also with a mean temperature of 81 0F (27 0C) that varies little over the year. The mean annual rainfall is 190 in (4,826 mm), with January and February being slightly drier than the average of all other months. In Kosrae, there are elevated temperatures, heavy rainfall and high humidity. The average annual rainfall is 203 in (5,000 mm). In the mountainous interior rainfall is estimated to be as high as 300 in (7,500 mm) annually. Average temperature is again 81 0F (27 0C) at sea level. Average monthly temperatures vary from the annual average by no more than 0.5 0F (1 0C), and the difference between the average minimum and maximum temperatures is less than 14 0F (8 0C)<sup>4</sup>. Although these islands have substantial amounts of rainfall annually, drought is a significant issue throughout Micronesia because of limited storage capacity and small groundwater supplies<sup>5</sup>.

# 1.2 Political and Legislative

The FSM has four levels of governance – National, State, municipal, and traditional. The National Government, located in Pohnpei, has three branches. The legislative power of the National Government is vested in the Congress of the Federated States of Micronesia. The Congress is comprised of four members (one from each State) elected for four-year terms and ten members (allocated to the States based on population) elected for two-year terms. The Executive power is vested in the President and Vice-President, elected by the Congress from amongst members serving four-year terms. Judicial power is decreed in the FSM Supreme Court, headed by a Chief Justice who is assisted by up to five Associate Justices.

Each of FSM's four State Governments has its own constitutional Government, consisting of the three branches: Executive, Legislative and Judicial. All States have a Governor and Lieutenant Governor. Executive offices are selected by the current Governor and approved by the State legislature. Each State may have fewer or more offices depending on their priorities and needs. Yap is the only State with a traditional leadership branch.

<sup>&</sup>lt;sup>4</sup> This section draws heavily from FSM Second National Communication under the UN Framework Convention on Climate Change, 2015

<sup>&</sup>lt;sup>5</sup> Keener, V. W., Marra, J. J., Finucane, M. L., Spooner, D., & Smith, M. H. (Eds.). (2012). Climate Change and Pacific Islands: Indicators and Impacts. Report for The 2012 Pacific Islands Regional Climate Assessment. Washington, DC: Island Press.

The National Constitution of the FSM is the foundation of all legal authorities and decision-making processes and each state has its own respective constitution. The state constitutions allow the states to enact state legislation consistent with state powers as provided for in the FSM Constitution. The FSM Constitution provides concurrent powers for the States to function as semi-autonomous governments in enacting legislation that addresses concerns and issues related to managing natural resources (other than land tenure) and to achieving sustainable development<sup>6</sup>.

At the constitutional/legislative level, responsibilities for climate change adaptation initiatives, ecosystem, and natural resource management are shared between the municipalities, states, and the national governments. Each state has jurisdiction of its surrounding natural resources out to 12 nautical miles, and manages its resources through a combination of policies, resource management agencies, and delegation to municipalities. The FSM also has diverse land tenure systems, and communities across the country own and manage large sections of terrestrial and near-shore coastal areas. The national government is also responsible for managing oceanic resources from 12 to 200 nautical miles. The National Government provides guidance and technical assistance, upon request, to the States.

### 1.3 Demography

The April 2010 FSM Population and Housing census provided a national population count of 102,843 persons, comprising of 52,193 males and 50,650 females. This represents a decrease of 4,178 people compared to 2000, reflecting an annual population growth rate of -0.4 percent per year over the past ten years. In comparing this growth rate by state, Pohnpei had the highest growth rate of 0.48 percent per year over the 10 years since 2000 followed by Yap with about 0.12 percent, especially in the Outer Islands of Yap. In contrast, Chuuk and Kosrae both lost population to the other states or to other countries<sup>7</sup>. The total populations of the 4 states were as follows: Chuuk: 48, 654, Kosrae: 6,616, Pohnpei: 36,196 and Yap: 11,377. There are 4% fewer women of child bearing age in the FSM today than 10 years ago and the population is declining for the first time in recent history<sup>8</sup> and long-range population projections suggest that little population growth can be expected in FSM for the foreseeable future9. FSM is at an early stage of the process of urbanization with about 22 percent of its population living in the urban areas (urban areas include Colonia in Yap, Weno in Chuuk, Kolonia in Pohnpei and Lelu in Kosrae), a slight increase from the level estimated in 2000. According to the 2010 FSM Census, 22,924 out of the total population of 102,843 live in the various defined urban areas across

<sup>&</sup>lt;sup>6</sup> This section draws heavily from FSM Second National Communication under the UN Framework Convention on Climate Change, 2015

<sup>&</sup>lt;sup>7</sup> Summary Analysis of Key Indicators from the FSM 2010 Census, FSM Office of Statistics, Budget, Overseas Development Assistance and Compact, 2010

<sup>&</sup>lt;sup>8</sup> Enhancing the Climate Change Resilience of Vulnerable Island Communities in Federated States of Micronesia, Secretariat of the Pacific Regional Environmental Program (SPREP) Proposal to the Adaptation Fund, 2017

<sup>&</sup>lt;sup>9</sup> FSM Second National Communication under the UN Framework Convention on Climate Change, 2015

the four states compared to 79,919 that live in rural areas<sup>10</sup>. The population is predominately Micronesian comprising of 8 major ethnolinguistic groups and numerous spoken dialects. Each state has its own languages, culture, local government, and traditional systems. English is the country's official language of government and for secondary and tertiary education<sup>11</sup>.

See Table 1 below from the Summary Analysis of Key Indicators from the FSM 2010 Census demonstrating population changes between 2000 and 2010, population by state and ratio of urban to rural populations.

Table 1: Population distribution per state/urban to rural population distribution for FSM<sup>12</sup>

	2000			2010			Percent Urban		Percent Rural		Urban-Rural Ratio	
	Total	Urban	Rural	Total	Urban	Rural	2000	2010	2000	2010	2000	2010
FSM	107,008	23,308	83,700	102,843	22,924	79,919	21.8	22.3	78.2	77.7	27.8	28.7
Yap	11,241	1,234	10,007	11,377	840	10,537	11.0	7.4	89.0	92.6	12.3	8.0
Chuuk	53,595	13,802	39,793	48,654	13,850	34,804	25.8	28.5	74.2	71.5	34.7	39.8
Pohnpei	34,486	5,681	28,805	36,196	6,074	30,122	16.5	16.8	83.5	83.2	19.7	20.2
Kosrae	7,686	2,591	5,095	6,616	2,160	4,456	33.7	32.6	66.3	67.4	50.9	48.5

## 1.4 General Economy

The public sector plays a central role in the economy, as the national and state-level governments employ over half of the FSM's employed people and 38% of the GDP comes from National and State governments jobs. Agriculture is primarily subsistence farming and natural resources available for economic purposes are limited to timber, marine products, deep-seabed minerals, and phosphate. The backbone of the economy is subsistence farming and fishing. According to the 2010 census, of the country's total labor force of around 32,000, about one in five self-reported as being engaged in the informal subsistence sector<sup>13</sup>. While there is potential for a tourism industry, development is restricted by the country's isolation, high airfares and limited infrastructure for tourists. Geographic isolation and poorly developed infrastructure are major impediments to FSM's economic growth, and poverty is among the highest in the Pacific region<sup>14</sup>.

\_

<sup>&</sup>lt;sup>10</sup> Summary Analysis of Key Indicators from the FSM 2010 Census, FSM Office of Statistics, Budget, Overseas Development Assistance and Compact, 2010

<sup>&</sup>lt;sup>11</sup> Federated States of Micronesia Infrastructure Development Plan FY2016-FY2025, Government of FSM

<sup>&</sup>lt;sup>12</sup> Summary Analysis of Key Indicators from the FSM 2010 Census, FSM Office of Statistics, Budget, Overseas Development Assistance and Compact, 2010

<sup>&</sup>lt;sup>13</sup> Summary Analysis of Key Indicators from the FSM 2010 Census, FSM Office of Statistics, Budget, Overseas Development Assistance and Compact, 2010

<sup>&</sup>lt;sup>14</sup> Enhancing the Climate Change Resilience of Vulnerable Island Communities in Federated States of Micronesia, Secretariat of the Pacific Regional Environmental Program (SPREP) Proposal to the Adaptation Fund, 2017

#### 1.5 Overview of the Importance of Ecosystems to livelihoods in the FSM

Due to a rare combination of geographic isolation and biological diversity, Micronesia's islands are exemplary microcosms for conservation, with some habitats and natural communities found nowhere else on earth. Yet the features that make these islands exceptional also make them especially vulnerable to environmental threats such as deforestation, unsustainable fishing practices, invasive species and climate change. Half of the species in the world that have become extinct have been island species. Without immediate action, the people of Micronesia face continued degradation of the natural resources on which their culture and livelihoods depend.

While the total landmass of the FSM is only 4,840 square km, within that relatively small space exist 12 terrestrial biomes including: atoll forest, littoral beach strand, mangrove forest, swamp forest, freshwater marsh, riparian forest, freshwater rivers and streams, grassland, secondary (agro) forest, primary forest, rain forest, and crest (dwarf or montane cloud) forest. The country's marine biomes include: mangrove forest, estuaries, sea grass beds, lagoons, coral reefs, and open ocean. The biodiversity within these biomes is characterized by a high rate of endemism and a profusion of species. For example, the country is home to more than 1,200 species of ferns and flowering plants, more than half of which are endemic species. More than 1,000 species of fish and more than 350 types of coral inhabit the country's coastal and marine areas. The FSM is also widely



Pohnpei, FSM. Photo © MCT

known as a critical corridor for commercially important migratory fish stocks, including skipjack, yellowfin, and bigeye tunas. The majority of the islands in the FSM are small

coral or coralline islands. These islands serve as critical nesting and spawning sites for many species, including: pelagic and reef fish, seabirds, turtles, sharks, rays, and clams. Within the FSM are also 'high' volcanic islands, notably the islands of Pohnpei, Kosrae, and inner lagoon islands within Chuuk such as Weno and Fefan, and the main island of Yap, (Wa'ab). The FSM consists of two ecoregions. The Yap tropical dry forest ecoregion is characterized by a monsoon-like climate with rainy seasons followed by periods of drought. The other three States share the Carolines' tropical moist forest eco region characterized by heavy rainfall.

The services provided by the ecosystems described above are critical for the maintenance of the FSM's population, as the majority of its just over 100,000 people depend on the country's ecosystems for their livelihoods, both for subsistence and as sources of income. Watersheds, fisheries, fresh water lenses, and agroforests provide the population with food, raw materials, water, and medicines. Many communities practice agroforestry, a farming system characterized by multi-storied crop production. It is widely estimated that these agroforests take up about 35% of the country's landmass and include root crops such as taro and yam, as well as food trees such as banana, coconut, and breadfruit – there are over 133 cultivar names for breadfruit in Pohnpei alone. Due to the relatively small size of the islands of Micronesia, land-based activities quickly and drastically affect adjacent coastal and oceanic ecosystems.

The widespread acceptance of the "ridge to reef" concept in the FSM reflects the understanding of the land–sea connection. Pacific Islanders are aware of, and sensitive to, upstream effects on downstream communities, as activities often affect members of the same village. Coral reef conservation begins on land and requires an integrated watershed management approach<sup>15</sup>. Fisheries provide a principal source of protein and income for the FSM's inhabitants, with widespread subsistence and small-scale commercial fishing of reef fish and marine invertebrates. However, overharvesting of reef fish and invertebrates presents a critical challenge and climate change is further exasperating the problem.

In addition to these provisioning services, the islands' ecosystems also provide critical protection against storm surges, king tides, typhoons, and other natural disasters and contribute to mitigating erosion and buffering wind and waves during storms, storage and processing of soil nutrients, natural waste management, pollution control and detoxification, habitats for resident and transient birds and animals and the provisioning of pollinators for the reproduction of plant populations. The FSM's ecosystems are also a key component to the cultures within the country. For more than 2,000 years, inhabitants of the region have lived off the reefs and lands and these environments have shaped island lifestyles, creating strong cultural identities and attachments to the environment that persists today.

<sup>&</sup>lt;sup>15</sup> Richmond, Kostka, Idechong (2009). Reef Ecology and Conservation

#### **Box 1: Sea Level Rise, Coastal Erosion and Sedimentation**

FSM has experienced some of the highest rates of sea-level rise around the world during the period of available satellite and tide gauge monitoring. Sea level rise poses a severe coastal erosion threat to islands in the FSM, with potential impacts on the natural environment, water resources, infrastructure, food production and human habitation. The threat is particularly acute on low-lying atolls, although high islands are not immune.

There is the potential for a self-reinforcing spiral of erosion. Coastal erosion fragments mangrove stands, leaving shorelines more vulnerable to storm damage and further erosion. The resulting increase in terrigenous sedimentation and turbidity in near-shore areas degrades the health of protecting coral reefs, increasing the islands' vulnerability to further erosion and reducing the supply of atoll-building marine sediments.

Healthy marine ecosystems, that are resilient to the impacts of climate change, will help mitigate these impacts by maintaining natural and protective coastal and reefal geomorphic, sedimentary and hydrodynamic processes.



Pohnpei, FSM. Photo © Dr. Peter Houk, University of Guam

Most relevant, FSM communities depend heavily on nature and the services it provides for subsistence and cash income. Benefits from ecosystems have a quantifiable monetary income value that means when an ecosystem degrades and fails to provide food, raw materials and water, households have to compensate the loss by purchasing those goods and services. A survey conducted in 2016 on the dependence of FSM communities on ecosystem services showed that at three sites in the FSM (Malem in Kosrae, Pakin in Pohnpei and Oneisomw in Chuuk), 75% of the household

benefits come directly from marine (i.e., coral reefs, seagrasses) and terrestrial (i.e., mangroves, upland forest) ecosystems. Therefore, nature plays a substantial role for the survival of these communities. Across the three sites, fishery (e.g., reef fish, pelagic fish, crustacean) contributes to 11.2% of the household incomes and to 47.5% of household subsistence. Conservation and protection of ecosystems also have implications for the traditional culture of Micronesians of sharing and caring for others which has contributed to protecting the most vulnerable in the communities. Indeed, 58.7% of household income comes from marine ecosystem provisioning services, corresponding approximately to US\$500 a month per household, more than 10% is shared with clan or family members 16.

#### 1.6 Overview of the Importance and Value of Fisheries to the FSM

Near-shore fisheries have played a central role in Micronesian societies for generations, being sustainably exploited for subsistence purposes under customary ways. In addition to providing food security, human well-being, and cultural value, nearshore fisheries have increasingly been exploited for economic benefits over the last few decades. Unfortunately, due to the introduction of a market economy, easy access to new technologies (such as power boats) and some erosion of traditional values, overfishing has become an urgent and critical threat to the marine environments of the region. **Today**, artisanal fishing represents the main source of dietary protein and one of the largest economic sectors in the FSM. Local nearshore commercial fisheries are estimated to provide nearly 2 million pounds-per-year, valued at USD \$3 million (See Table 2 below). Perhaps more importantly, commercial fisheries provide a reliable source of income for fishing households in many rural areas where income opportunities are limited at \$1.6 million-per-year for fishers' income. Non-commercial fisheries do not provide direct cash benefits, but they do provide a disproportional amount of food for many families across FSM. Conservative estimates suggest nearly 8 million pounds are caught for subsistence purposes in the FSM every year (See Table 3 below). The estimated value of these landings is over \$16 million every year. In sum, an estimated 9 million pounds of fish are caught every year by local and commercial fishers, accounting for an estimated economic value of \$16.7 million (or 5% of FSM GDP; Table 3 below).

Table 2: Human pressure index (people per square mile of reef area), estimated annual commercial landings of reef and nearshore pelagic fishes (x1,000 lb per year), estimated annual value of combined nearshore commercial landings (USD \$ millions per year), and estimated proportion of overall annual economic value that results in net income for fishing families (x1,000 \$ per year), for each state and the whole FSM.<sup>17</sup>

<sup>&</sup>lt;sup>16</sup> Brander, L., Hagedorrn, L., & Franco, C., Cost-Benefit analysis for Malem (Kosrae, FSM) climate change adaptation strategies, Cost-Benefit analysis for Pakin, (Pohnpei, FSM) and Cost-Benefit analysis for Oneisomw, (Chuuk, FSM) climate change adaptation strategies, climate change adaptation strategies, from the "Building the resilience of communities and their ecosystems to the impacts of climate change in Melanesia and Micronesia" financed by the German Federal Ministry for the Environment, Nature Conservation, and Nuclear Safety (BMUB) International Climate Initiative (IKI)

<sup>&</sup>lt;sup>17</sup> Houk et al. 2012, Houk et al. 2017, Cuetos-Bueno and Hernandez-Ortiz 2015, and Hernandez-Ortiz et al. 'unpublished data', on commercial nearshore fisheries in FSM

State	Population (2010)	Person per reef area (person/mi²)	Reef landings (x1000 lb)	Pelagic landings (x1000 lb)	Overall landings (x1000 lb / year)	Value (million \$)	Fishers income (x1000 \$)
Chuuk lagoon	36,152	41	583	134	717	1.25	703
Kosrae	6,616	739	16	22	38	0.07	20
Pohnpei	34,789	262	552	235	787	1.38	772
Yap proper	7,371	142	132	56	188	0.33	159
FSM			1,283	447	1,730	3.03	1,654

Table 3: Overall nearshore fisheries in FSM. Estimations of annual commercial and subsistence landings (x1,000 lb per year), estimated annual value of combined landings (million \$ per year), and contribution to state and national annual GDP (%)<sup>18</sup>.

	Commercial landings (x1000 lb / year)	Subsistence landings (x1000 lb / year)	Overall landings (x1000 lb / year)	Overall value (million \$ / year)	Contribution to GDP (%)
Chuuk lagoon	717	3227	3945	6.9	7.5
Kosrae	38	172	211	0.4	1.7
Pohnpei	788	3544	4332	7.6	5.2
Yap proper	188	847	1035	1.8	3.4
FSM	1730	7791	9523	16.7	5.2

Despite the clear economic and social benefits that fisheries provide, worrisome trends have been observed over the last decades. Over the past decade, combined efforts of national and state management agencies, regional research institutions, and non-governmental organizations have begun to formally review the status of FSM nearshore fisheries. There is currently a growing consensus of studies describing fisheries declines within many FSM states. The following patterns have now been documented in published and ongoing studies:

1. Large species that are most vulnerable to fishing have become rare on most FSM reefs, and are rarely found in fisheries landings today. These species represent large and iconic species of groupers, the Napoleon Wrasse, and the Bumphead parrotfish<sup>19</sup>. Given their slow growth these species have been the first to disappear from Micronesian commercial fisheries despite their high value to culture, tourism, and reef ecology (red area, Figure 2a below).

<sup>19</sup> Houk, P. et al., 2012. Commercial coral-reef fisheries across Micronesia: A need for improving management. Coral Reefs, 31(1), pp.13–26.

14

<sup>&</sup>lt;sup>18</sup> Houk et al. 2012, Houk et al. 2017, Cuetos-Bueno and Hernandez-Ortiz 2015, Hernandez-Ortiz et al. 'unpublished data', on commercial fisheries in FSM

- 2. Many medium-sized target fishes that are commonly found in our commercial markets are now showing strong declines in mean body sizes (orange area, Figure 2a below). This was seen for many of the same species across most FSM jurisdictions<sup>20</sup>. This results in many fishes being captured before they reach optimal sizes, and often before they have a chance to reproduce (Figure 3 below). A clear example of this shift was found in Kosrae, where clear changes were noted in fishery over the past 25 years<sup>21</sup>.
- Modern fish landings are slowly becoming dominated by smaller-sized herbivores that can grow and reproduce quickly (green area, Figure 2a below). The dominance of these species comes at a major ecological and financial cost. Fishers must spend more time catching more smaller fish to meet the same economic demands. Ecologically, smaller species have disproportionally lower ecological functions and can't keep our reefs free of algae that are slowly outcompeting corals for space on the reef. These impacts permeate throughout our economy and culture.

In general, fishers across the FSM have a clear memory of the "good old days", when the waters around of their islands were full of large fish ready for the taking. Fishers today find it increasingly difficult to fulfill their catch needs, spending more time and money traveling to isolated reefs, spearing fishing at night instead of daytime, and diving deeper. This sequence of events is not unique to the FSM, and is becoming more common across the tropical Pacific, eventually leading islands (i.e. Guam) to highly depend on expensive fish or processed food imports to fulfill local nutritional needs.

Figure 2 (a and b): Overtime changes of fisheries in the FSM

Background color indicates status/resilience of different type of fish; a). More resilient species (red background) have now become very rare in the FSM, and are rarely found in landings today. Mid-sized species (orange background) dominate current FSM commercial landings, yet, clear evidences of overharvesting for many of these species are becoming evident (i.e. decreases in sizes). Lastly, small-size species that are very resilient to fishing are overtime becoming dominant in landings, but at a socio-ecological cost (i.e. loss of coral resilience). A clear example of this shift was found in Kosrae, where changes were noted in the fishery over the past 25 years<sup>22</sup>.

<sup>&</sup>lt;sup>20</sup> Houk, P. et al., 2017. An applied framework to assess exploitation and guide management of coral-reef fisheries. Ecosphere, 8 (March), Houk P, Camacho R, Johnson S, McLean M, Maxin S, Anson J, et al. (2015) The Micronesia Challenge: Assessing the Relative Contribution of Stressors on Coral Reefs to Facilitate Science-to-Management Feedback. PLoS ONE 10(6),Houk, P. et al., 2012. Commercial coral-reef fisheries across Micronesia: A need for improving management. Coral Reefs, 31(1), pp.13–26

<sup>&</sup>lt;sup>21</sup> Houk, P. et al., 2017. An applied framework to assess exploitation and guide management of coral-reef fisheries. Ecosphere, 8 (March) and McLean, M. et al., 2016. Local Stressors, Resilience, and Shifting Baselines on Coral Reefs. PloS one, 11(11).

<sup>&</sup>lt;sup>22</sup> Houk, P. et al., 2017. An applied framework to assess exploitation and guide management of coral-reef fisheries. Ecosphere, 8 (March) and McLean, M. et al., 2016. Local Stressors, Resilience, and Shifting Baselines on Coral Reefs. PloS one, 11(11).

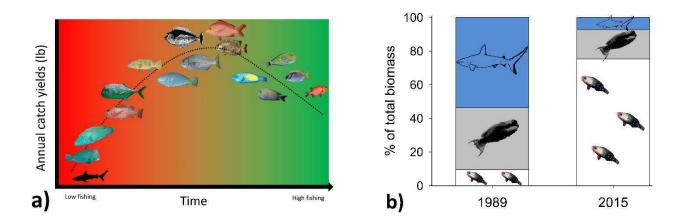
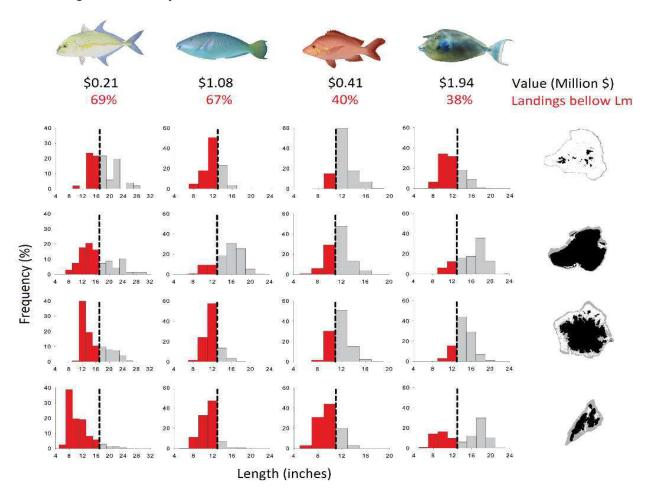
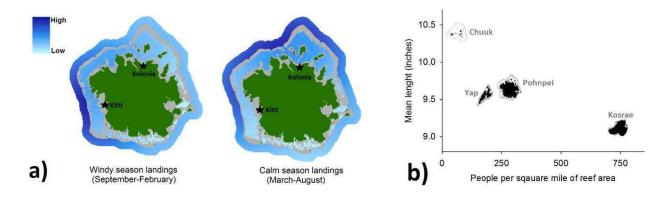


Figure 3. Declines in Medium-Sized Target Fish in the FSM Four medium-sized target fishes that are commonly found in our commercial markets (annual economic value shown in black numbers) are already showing strong declines in mean body sizes. Many fishes being captured before they reach optimal sizes, and often before they have a chance to reproduce (shown as red bars, and red numbers). Lm=mean length at maturity.



A last line of evidence highlighting the depletion of FSM's valuable fisheries comes from examining geographical gradients of fish populations and landings<sup>23</sup>. Pohnpei is used as an example, but similar findings exist across the FSM. Fisher effort and landings now follow weather patterns closely, as fishers from Pohnpei quickly shifted their fishing efforts from the south-west (wind protected) to the north-east side of the islands during calmer summer months. Most fishers in Pohnpei come from the community of Kitti on the southern part of the island and the shift represents an increase in travel distance and fisher costs (Figure 4a below). The profits from improved catches clearly offsets the higher fisher costs however, the fisheries expansion leaves declining reefs and low value fisheries for many other aspects of society. Further, geographical gradients of depletion can also be observed at the national level, as mean size of commercially caught fish are smaller from islands where human pressure is highest (less reef area available for more people; i.e. Kosrae), but higher for Chuuk, where human pressure is lowest (Figure 4.b below).

Figure 4 (a and b): Shift on fishing pressure associated with dominant wind seasons in Pohnpei, despite increasing fishing costs to access north-west reefs during calmer months, suggest localized depletions at more accessible sites in the leeward side of the island (A). Further, depletion gradients can be also observed at a cross-island scale, as mean size of commercial landings decreases alongside human pressure index (people per square mile of reef area (B).



Local nearshore fisheries are a fundamental component of FSM societies, as they have been for countless generations. Yet, clear declines in fishing success have been observed, alongside increasing subsistence and commercial harvesting, the demise of traditional management over the last decades and the impacts of climate change. These trends threaten long-term sustainability of these fisheries and the fundamental role they provide for local food and economic security. In addition, impacts on fish populations have been identified as the main driver of declining coral reef

<sup>&</sup>lt;sup>23</sup> Houk, P. et al., 2017. An applied framework to assess exploitation and guide management of coral-reef fi sheries. Ecosphere, 8 (March), Houk P, Camacho R, Johnson S, McLean M, Maxin S, Anson J, et al. (2015) The Micronesia Challenge: Assessing the Relative Contribution of Stressors on Coral Reefs to Facilitate Science-to-Management Feedback. PLoS ONE 10(6), McLean, M. et al., 2016. Local Stressors, Resilience, and Shifting Baselines on Coral Reefs. PloS one, 11(11).

habitats<sup>24</sup> threatening the wide array of ecosystem services provided by these ecosystems (i.e. coastal protection).

In the last ten years, non-governmental organizations, universities, and researchers in Micronesia have made considerable progress towards institutionalizing science-to-management feedback loops that are positively influencing decision makers and policy across the region, particularly in the area of fisheries management. For example, in June 2015 a team of researchers published: The Micronesia Challenge: Assessing the Relative Contribution of Stressors on Coral Reefs to Facilitate Science-to-Management Feedback. The researchers took a standardized approach and scored ecosystem conditions across coral reef monitoring sites in the FSM, the Republic of the Marshall Islands, and the Commonwealth of the Northern Mariana Islands. The analysis showed that fishing pressure, acting alone on outer reefs or in combinations with pollution in some lagoons, best predicted both the decline and variance in ecosystem condition. Moreover, the study suggests that "linking comprehensive fisheries management policies and targeting the management of pollution, will strengthen and preserve ecosystem services that coral reefs provide to societies in the face of climate change".

One of the key contributors to the economy of the FSM is offshore fisheries, primarily in the form of fishing licenses fees but also in its contribution through local transshipment and related services to the offshore fishing industry. FSM is one of the richest tuna fisheries in the world and the Pacific. The revenues derived from the offshore fisheries industry, comprised largely of foreign vessels, are a major source of income for the FSM economy. The fishing license fees are a major contributor to the national government's revenues, contributing over \$60m in revenues to the national government in 2015 or more than 50% of non-grant revenue (see Figure 5), figures that have grown rapidly in recent years with the introduction of new management schemes.



-

<sup>&</sup>lt;sup>24</sup> Houk P, Camacho R, Johnson S, McLean M, Maxin S, Anson J, et al. (2015) The Micronesia Challenge: Assessing the Relative Contribution of Stressors on Coral Reefs to Facilitate Science-to-Management Feedback. PLoS ONE 10(6).

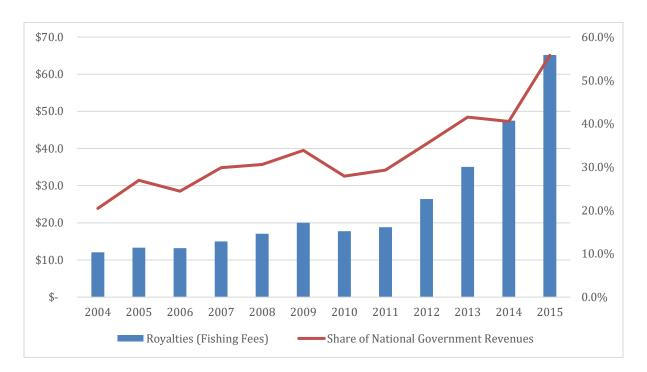


Figure 5: FSM Government Fishing License Fees (\$m) and % Share of National Revenue (excluding Grants)<sup>25</sup>

The offshore fishing fee revenues accrue to the FSM National Government with very little of these revenues directly benefitting state governments which have responsibilities for near-shore fisheries and nearshore management. With the fishing license revenues increasing in FSM, the national Government has been able to make additional contributions to its national trust fund in preparation for the impending end of economic assistance provided under the Compact of Free Association with the United States in 2023. Sound management of these additional fishing license revenues will be critical to ensuring fiscal sustainability post-2023.

Sustainability of the tuna fishery and its interaction with nearshore fisheries has been a central theme of fisheries resource management in the Pacific in recent years with development of the Regional Roadmap for Sustainable Pacific Fisheries in 2015 that acknowledged the impacts of overfishing and climate change on both offshore and near-shore fisheries. The value of the high seas fishing is shown in Figure 6. These figures do not account for the value of illegal, unreported and unregulated fishing (IUU) estimated at \$616.11m leading to an estimated loss of rent of around \$152.67m.

<sup>&</sup>lt;sup>25</sup> FSM Macroeconomic Fiscal Forecasting Framework, December 2016 -Website: http://www.pitiviti.org/initiatives/economics/fsm.php

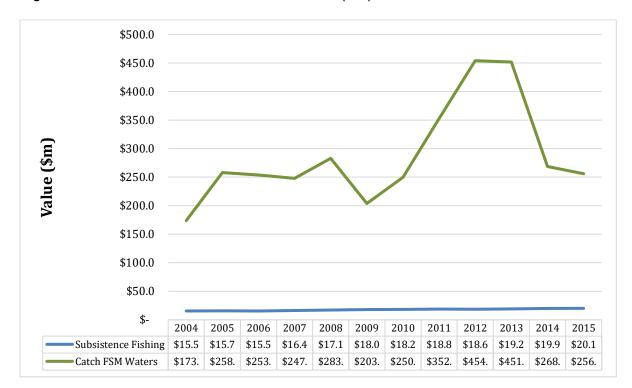


Figure 6: Value of Offshore Fisheries in FSM (\$m)<sup>26</sup>

Still, for the Pacific Islands, nearshore fisheries are more significant to food security than offshore fisheries. While offshore fisheries make more money for the islands, nearshore fisheries are more vital to food security to the peoples of the Pacific because most of the offshore fishes are sent to offshore markets. Moreover, the nearshore fisheries draw economic activities such as dive tourism and keep the reef resources healthy for food security and climate resilience.

## 2.0 Climate Change Impacts and Changes to the Marine Ecosystems in FSM

The growing body of research about the relationship between climate change and ecosystem health in the FSM confirms anecdotal observations that healthy, functional ecosystems are crucial to the success of climate change adaptation strategies<sup>27</sup>. As described in the FSM's Second National Communication to the United Nations Framework Convention on Climate Change, the climate-change risks facing the country are increasingly documented through extensive vulnerability and adaptation assessments.

<sup>&</sup>lt;sup>26</sup> FFA, Catch and Catch Values of WCPO Fisheries by Waters and Fleet, 2016, -Website:

https://www.ffa.int/node/1877, FSM Macroeconomic Fiscal Forecasting Framework (Microsoft Excel Spreadsheet), December 2016 -

Website: http://www.pitiviti.org/initiatives/economics/fsm.php

<sup>&</sup>lt;sup>27</sup> Federated States of Micronesia (2014) *Fifth National Report to the Convention on Biological Diversity*. Palikir, Pohnpei.

While tropical coral reefs are among the most productive and important ecosystems in the world, climate change stressors are quickly affecting their ability to thrive, nourish and protect marine species and protect the people and communities that depend on them. Two climate change related impacts pose potentially catastrophic threats to the long-term survival of coral reef ecosystems in the Pacific Islands region: rising sea-surface temperatures and changes in ocean chemistry. Coral bleaching that causes corals to expel their crucial, colorful symbiotic algae and thus turn white is already occurring across the region. A rapid ecological assessment in Chuuk in early 2016 and recent assessments in Pohnpei and Kosrae found significant coral bleaching as evidence of this dangerous trend<sup>28</sup>. Intense coral bleaching is often followed by coral death, though corals can recover from mild bleaching events. Adding to the stress of high temperatures is the increasing acidification of the ocean, caused by rising levels of carbon dioxide in the air that is then absorbed by seawater. One of the impacts of ocean acidification is that less carbonate is available in the form necessary for coral reefs to build their calcium carbonate skeletons. The skeletons that these small coral polyps build are a fundamental building block of coral reef ecosystems, which are in turn, vital for the survival of communities in the FSM.

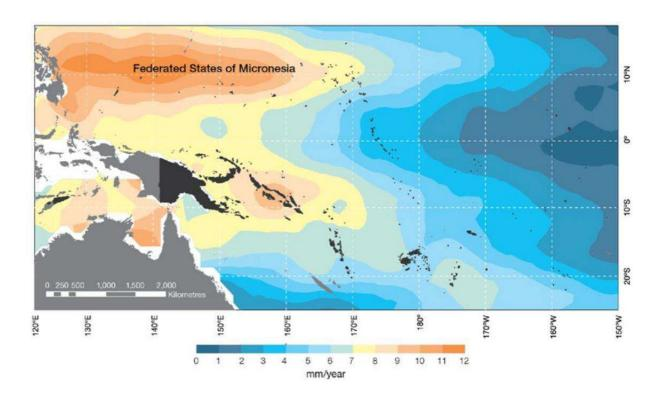
Shifting weather patterns are affecting the health of the marine environment and food and water security. The tropical west Pacific is the site of pronounced ENSO conditions. El Niño conditions are characterized by a general decrease in the intensity of the trade winds; in the FSM, this is already causing a decrease in net precipitation, which is leading to persistent drought, especially during strong events such as those that occurred in 1997-1998 and a 2015-2016 event that caused severe drought and storms across Micronesia. La Niña conditions are characterized by intensification of the trade winds, driving a rise in sea level and precipitation. Rising sea level generates coastal erosion, dangerous marine inundation, and salt contamination of soil, food, and water sources.

As sea level rise has accelerated above rates in the late 20th century when most land use planning and development took place, current land use policies and development planning may not take into consideration issues related to present sea-level rise. FSM has experienced some of the highest rates of sea-level rise around the world during the period of available satellite and tide gauge monitoring. Monthly averages of the historical tide gauge, satellite (since 1993) and gridded sea-level (since 1950) data agree well after 1993. The sea-level rise near the Federated States of Micronesia measured by satellite altimeters (See Figure 5 below) since 1993 is over 0.39 inches (10 mm) per year, larger than the global average of  $0.125 \pm 0.015$  inches  $(3.2 \pm 0.4 \text{ mm})$  per year<sup>29</sup>.

Figure 7: Rate of Sea Level Change, January 1993 to December 2010<sup>30</sup>: The regional distribution of the rate of sea-level rise measured by satellite altimeters

<sup>&</sup>lt;sup>28</sup> Houk, P. et al (2016). *Status and management of coral reefs and fisheries resources in Chuuk Lagoon and Kuop Atoll, Federated States of Micronesia*. Technical report for the Nature Conservancy and the US Department of Interior. <sup>29</sup> Australian Bureau of Meteorology and Commonwealth Scientific and Industrial Research Organisation (CSIRO, Climate change in the Pacific: scientific assessment and new research. Volume 2. Country reports, 2011

<sup>&</sup>lt;sup>30</sup> Australian Bureau of Meteorology and Commonwealth Scientific and Industrial Research Organisation (CSIRO, Climate change in the Pacific: scientific assessment and new research. Volume 2. Country reports, 2011



FSM's climate and sea level are both strongly modulated by the ENSO. These variations are important as drought, floods and marine inundation due to high sea levels may damage soil and degrade food resources and drinking water. During an El Niño year, the mean sea level drops across most of Micronesia. During La Niña, the sea level is elevated above its normal value. These changes in sea level are highly coherent across the region from Yap to Guam, Chuuk, Pohnpei, and Kosrae. These circumstances increase the vulnerability of coastal communities to climate impacts. Mean sea-level is projected to continue to rise over the course of the 21st century. There is very high confidence in this direction of change because sea-level rise is a physically consistent response to increasing ocean and atmospheric temperatures, due to thermal expansion and to some degree, the melting of glaciers and ice caps<sup>31</sup>.

More than 80% of communities in the FSM are vulnerable to sea-level rise and flooding, given that most villages and settlements are situated in either coastal areas or in areas around rivers and streams. Salt-water intrusion is intensifying in coastal wetlands and groundwater systems and freshwater lenses on outer islands are increasingly vulnerable. The continued rising of sea surface temperatures has already led to the increased intensities of tropical typhoons in the region<sup>32</sup>. In April of 2015, Typhoon Maysak, a category 5 super-typhoon, caused widespread devastation across both Chuuk and Yap with high winds, sea level inundations and heavy rainfall. Nearly 29,000 people,

<sup>&</sup>lt;sup>31</sup> Australian Bureau of Meteorology and Commonwealth Scientific and Industrial Research Organisation (CSIRO, Climate change in the Pacific: scientific assessment and new research. Volume 2. Country reports, 2011

<sup>&</sup>lt;sup>32</sup> Federated States of Micronesia (2014) *Fifth National Report to the Convention on Biological Diversity*. Palikir, Pohnpei.

or more than a quarter of the country's population, were directly affected by the storm across the FSM, with costs for recovery exceeding \$8.5 million dollars. While the islands were still reeling from the ongoing effects of Typhoon Maysak, a severe drought caused by considerably lower than usual seasonal rainfall in early 2016 led the President of the FSM to declare a National State of Emergency. The severity of the 2016 drought across the region led local and international government agencies evaluating the situation to proclaim it the worst drought in recorded history.

In addition to the effects on the marine ecosystem, climate change is causing significant challenges for the other systems in the FSM. Across the country, stakeholders report that changing weather patterns have already resulted in different harvesting patterns than previously known. Across the region, the longer-than-usual periods of drought followed by heavier-than-normal rains are also increasing sedimentation run off and causing erosion that directly affects the well-being of the marine environment. Intensified rain can cause overflow from watersheds, contributing to excess nutrient runoff that can affect sea grass beds, which are another critical spawning sites for many species<sup>33</sup> (Houk, Golbuu, Gorong, Gorong, & Fillmed, 2013). Excessive nutrient runoff can also lead to severe algae growth that blocks light that is needed for plants, such as sea grass, to grow. When they die, the process of decay decreases the oxygen in the water killing fish, crabs and other aquatic animals<sup>34</sup>.

There is evidence that air temperatures are also increasing. The charts below show a steady increase in annual mean air temperatures between 1950 and 2010 in Pohnpei and Yap. These charts originally appeared in the FSM's Second National Communication to the United Nations Framework Convention on Climate Change and are based on information from the Australian Bureau of Meteorology and Commonwealth Scientific and Industrial Research Organisation.

<sup>&</sup>lt;sup>33</sup> Houk, P, Golbuu, Y. et al. Watershed discharge patterns, secondary consumer abundances, and seagrass habitat condition in Yap, Micronesia, Marine pollution bulletin, 2013

<sup>&</sup>lt;sup>34</sup> NOAA (2016). What is nutrient pollution? Retrieved from: http://oceanservice.noaa.gov/facts/nutpollution.html

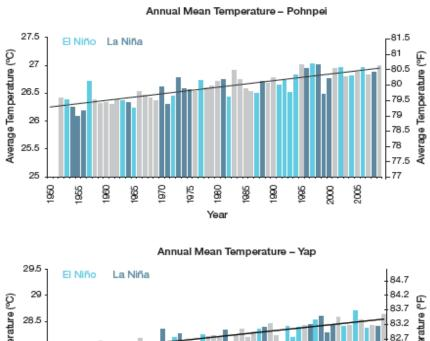


Figure 8: Annual Mean Temperature

Average Temperature (°C) 28 82.2 27.5 81.2 80.7 27 80.2 265 86 970 1975 885 8 8 8 89 8 985 Year

Already-occurring direct changes in ocean temperatures and chemistry are altering the physiological functioning, behavior and demographic traits (such as productivity) of the marine environment leading to shifts in size, spatial range and seasonal abundance of aquatic species and populations<sup>35</sup>. These changes are reducing the health of marine ecosystems and limiting their ability to provide both nutritional and protective services to the people of the islands. The project proposed here seeks to increase the resilience of these systems to combat the impacts on marine ecosystem services in the FSM.

#### 2.1 Institutional Arrangements for Climate Change

The FSM Government signed the UNFCCC on June 12, 1992 and Congress ratified it on November 18, 1993. On December 24, 1994, the Convention entered into force. The Kyoto Protocol was signed by FSM on March 17, 1998 and ratified by Congress on June 21, 1999. As a party to the UNFCCC and the Kyoto Protocol, On April 22, 2016 the FSM

-

<sup>&</sup>lt;sup>35</sup> Doney, S. et al (2012) Climate Change Impacts on Marine Ecosystems. Annual Review of Marine Science. (4) 11-37

signed the Paris Climate Accord and ratified it on July 22<sup>nd</sup>, 2016. FSM is dedicated to promoting effective strategies to combat Climate Change. Under the UNFCCC Framework, the FSM aims to maintain greenhouse-gas concentrations at an appropriate level so that ecosystems can adapt to climate change, and allow the economy to develop in a sustainable manner.

The Nationwide Climate Change Policy (NCCP, 2009), the National Energy Policy and State Action Plans (NEP, 2010), and the National Action Plan to Combat Land Degradation (NAP, 2011) and the National Biodiversity Strategy and Action Plan (NBSAP) are a few of the National and State-level plans and policies that the FSM is implementing to address major threats to the sustainability and economic and social viability of the country.

The Nationwide Climate Change Policy was adopted by FSM in 2009. The focus is to mitigate climate change, especially at the international level, and on adaptation at the National, State and community levels to reduce FSM's vulnerability to the adverse impacts of climate change. The Office of Environment and Emergency Management is designated as the focal point for all government climate change activities by law under Title 25 the FSM Environmental Protection Authority Act. The specific priorities of the NCCP include:

- creating a National climate risk management plan and road map for managing climate risk, supported by individual State plans that emphasize community-based adaptation;
- building food and water resiliency
- developing a National climate education program implemented through State, nongovernmental organizations and community groups;
- installing and maintaining climate-monitoring stations throughout FSM;
- prepare maps of inundation risk and vulnerability and develop an inundation timeline that can inform State and National plans

In 2013, the FSM Nationwide Integrated Disaster Risk Management and Climate Change Policy and Public Law No. 18-43 that corresponds to it were developed. Both are meant to introduce certain legal obligations for departments and agencies of the National Government in relation to climate change.

A Framework National Water and Sanitation Policy for the Federated States of Micronesia was developed in 2011. The objective of the framework is to provide the rationale and direction for a Comprehensive National Water and Sanitation Policy for the Federated States of Micronesia. Key elements of comprehensive policy will include a "Federated States of Micronesia National Water Outlook" and Water Sector Investment Plan. The intent of this policy is to mainstream the principles of Integrated Water Resource Management and Water Use Efficiency into national and state development planning and resource management.

The FSM has a Multi-State Hazard Mitigation Plan 2005, which was developed after an extensive process of consultation, led by what was then the National Emergency Management Office, involving stakeholders across all states within and outside government. FSM has also commenced integration initiatives from a common institutional platform for disaster risk reduction and climate change adaptation overseen by the Office of Environment and Emergency Management<sup>36</sup>.

A Council on Environmental Management and Sustainable Development (or Sustainable Development Council) chaired by the Vice-President was established through Presidential Order No. 14. The functions and purposes of the Sustainable Development Council are to advise and make recommendations to the President on matters affecting the environmental management and sustainable development of the FSM<sup>37</sup>.

In 2012 the FSM National government identified food security as a top priority in an official communication to the United Nations Framework Convention on Climate Change<sup>38</sup>. Given the geographic and economic realities of the FSM, the country's biodiversity and ecosystem services are an immediate and critical component of inhabitants' socioeconomic wellbeing and development. Given its importance, biodiversity management and conservation as a theme runs throughout the FSM's National Strategic Development Plan and is a key part of the FSM's contribution to reaching the Millennium Development Goals.

#### **Box 2: Ecosystem Degradation and Livelihoods**

Ecological degradation in Micronesia threatens not only the myriad of endemic and regional wildlife and ocean systems, but also the foundation of Micronesian cultures and communities. The Micronesian region is intricately connected in a web of ocean currents and widely dispersed islands. Our societal capabilities and economies derive directly from our relationships to each other, and from our fisheries, coral reefs, forests, and watersheds. Micronesia's diverse natural resources support the livelihoods and food security of Micronesians. The natural features that make the islands exceptional also make them highly vulnerable to the principal drivers of biodiversity loss and human poverty: habitat degradation, climate change, unsustainable fishing and other extractive practices, and invasive species and pests. Without immediate action, these threats, both local and external, will further deplete the natural resources upon which the FSM depends to sustain our cultures and livelihoods<sup>39</sup>

#### 3.0 Vulnerability Assessment

Like many pacific island countries, the Federated States of Micronesia is experiencing the adverse effects of the changing climate and are extremely vulnerable. As the FSM

<sup>&</sup>lt;sup>36</sup> This section draws heavily on the Federated States of Micronesia. (2012). *Second National Communication to the United Nations Framework Convention on Climate Change*. Palikir, Pohnpei.

<sup>&</sup>lt;sup>37</sup> Federated States of Micronesia Infrastructure Development Plan FY2016-FY2025, Government of FSM

<sup>&</sup>lt;sup>38</sup> Federated States of Micronesia. (2012). Second National Communication to the United Nations Framework Convention on Climate Change. Palikir, Pohnpei.

<sup>&</sup>lt;sup>39</sup> Micronesia Conservation Trust (2016). Strategic Action Plan 2016-2018.

relies heavily on its eco-system services to provide subsistence, income and protection from rising sea-levels, warming waters, cyclones, sea-surges and droughts, the need to protect them is vital to the ability of communities to adapt to climate change. In a recent Vulnerability Assessment (2016) completed by the FSM Department of Finance and Administration in collaboration with the Pacific Community and the Green Climate Fund (GCF), the following impacts were noted by state of the FSM<sup>40</sup>:

- . **For Yap:** recent and current stresses include earthquakes, tsunamis, typhoons, flooding, drought, and high seas storm surges in its outer-islands.
- . **For Chuuk**: droughts, typhoons, tropical storms, storm-waves, flooding, landslides, and high sea surges in its outer islands.
- . **For Pohnpei:** droughts, variable rainfall patterns, typhoons during El Nino periods, tropical storms, landslides and high sea levels during El Nina.
- . **For Kosrae**: tropical storms and typhoons, drought, landslides, higher than normal high tides, large sea swells, increased impact of storm surges and flooding as a result of sea level rise.

Many of these climate impacts are especially destructive to the marine ecosystem on which the country relies. The FSM has already felt these impacts and the outlook reinforces the need for immediate action.

Table 4: Summary of projected climate change impacts for each state<sup>41</sup>

Impacts:	Yap	Chuuk	Pohnpei	Kosrae
Reduced frequency of droughts	1	1	✓	✓
Decreased typhoon frequency	✓	✓	✓	1
Decreased frequency of severe storms	1	1	1	1
Increased ocean acidity	✓	✓	✓	1
Rise in sea levels up to 60cm by 2070	$\checkmark$	1	1	1
Increase in air and sea temperature up to 3.5 degrees celsius.	✓	✓	✓	✓
Land loss via erosion and salination	particularly in the low lying outer islands.	not indicated	particularly in the low lying outer islands.	1
More often extreme rainfall days	$\checkmark$	$\checkmark$	✓	✓

<sup>&</sup>lt;sup>40</sup> FSM Department of Finance and Administration (2016), *Rapid Vulnerability Assessment Report: Federated States of Micronesia Readiness Phase*. Pacific Community, Green Climate Fund.

<sup>&</sup>lt;sup>41</sup> FSM Department of Finance and Administration (2016), *Rapid Vulnerability Assessment Report: Federated States of Micronesia Readiness Phase*. Pacific Community, Green Climate Fund.

The assessment concluded, that at present, all states do not have the required 'high' level of adaptive capacity required to ensure adaptation to the effects of climate change. Despite some variation in their adaptive capacities in the 'medium and low' levels, all States are highly vulnerable due mainly to a combination of capacity issues to respond to climate impacts in a timely manner and to isolated and dispersed geographies. Institutional capacity to secure sufficient funds and implement coordinated adaptation and mitigation projects is inadequate, making progress slow and challenging. This makes those living in rural areas, outer islands, and coastal communities especially vulnerable, given the long distances, at times unfavorable weather, logistics and challenges with the high cost of inter-island transportation making it particularly difficult to deliver assistance and implement projects<sup>42</sup>.

Table 5 Adaptive Capacity by state:

FSM State:	Sensitivity	Adaptive Capacity	Vulnerability
Yap State	High	Medium	High
Chuuk State	High	Low in all sectors, except Medium in Fisheries, coastal ecosystem and biodiversity	High
Pohnpei State	High	Medium	High
Kosrae State	High	Medium in all sectors, except Low in the Private Sector.	High

As has been highlighted elsewhere in this proposal (Part 1, 1.5), the residents of the FSM remain largely dependent on the marine ecosystem for subsistence and income. In addition to formal income-generating activities, subsistence livelihoods are prevalent throughout the country. According to the 2010 census, of the country's total labor force of around 66,000, about one in five self-reported as being engaged in the informal subsistence sector<sup>43</sup>. These stakeholders (including mostly small-scale farmers and artisanal fishers and low-income families) constitute more than 50 percent of the population, and approximately 60 percent of those are women and children. Fishers in Pohnpei are concerned about resource decline and desire reforms that improve their livelihood<sup>44</sup>. Moreover, as coastal communities depend heavily on their local fishery, the fishery then becomes the key to community sustainability. An intact fishery will therefore lead to increased societal cohesion which in turn increases the health and well-being of communities.

<sup>&</sup>lt;sup>42</sup> This section draws heavily from: FSM Department of Finance and Administration (2016), *Rapid Vulnerability Assessment Report: Federated States of Micronesia Readiness Phase*. Pacific Community, Green Climate Fund.

<sup>&</sup>lt;sup>43</sup> Office of Statistics, Budget and Economic Management, Overseas Development Assistance, and Compact Management, 2010

<sup>&</sup>lt;sup>44</sup> K. L. Rhodes, unpublished data 2013

To ensure that the communities of the FSM continue to be able to rely on their marine ecosystems and increase their adaptive capacity, planning must consider the economic, social and environmental benefits of projects. These benefits must include:

- . resources for the sustainable finance of the marine ecosystem through protected areas networks
- . enforcement and policies
- . funding for small scale eco-system based adaptation projects in communities, positive impacts on health and nutrition
- . local community empowerment to implement projects and in turn experience higher levels of social cohesion and capacity
- . preservation of traditional values and pride in local culture
- . a reduction in the stressors of climate change on the marine ecosystem



Nahlap, FSM. Photo © Alyson Gombos

## 3.1 National, Local and Community Level Responses to Vulnerability

In the past few years there has been significant momentum driven by government, non-governmental, and community partners to address these issues. These multi-actor/agency activities have resulted in positive advances. Taking Pohnpei as the example, state government agencies partnered with MCT and a number of local, regional and international conservation groups and community partners to form a Fisheries

Working Group in 2014. Using fisheries and market data gathered with support from a series of complementary projects, the Fisheries Working Group created a clear and easily communicated message about the status of Pohnpei's reefs and marine resources. The Fisheries Working Group also supported the establishment of the state's first fisher and market owner-led Fisheries Advisory Council (Menin Katengensed). Together these groups conducted an extensive fisheries awareness campaign. As a result, municipal and traditional leaders strengthened fisheries management at the community level, calling for moratoriums on several highly threatened and flagship species such as the Napoleon Wrasse, bump head parrotfish, giant clams and giant groupers. Additionally, Pohnpei state adopted a number of new regulations in the second and third quarters of 2015, including size-based regulations for key herbivores as well as additional regulations for harvesting predators.

Building on advances at the state level, the FSM National Government received a grant from the World Bank PROPFish to develop a national nearshore fisheries management plan. A key part of this plan involves ensuring sustainable financing for nearshore fisheries by tapping into the FSM's national revenues from pelagic fishing license fees and setting aside a percentage to fund fisheries management activities. In support of the national plan, MCT and its partners are implementing a bottom-up approach by supporting the development of municipal plans that will in turn inform and feed into the national plan. Since January of 2016, two municipalities in the state of Pohnpei and one municipality in the state of Chuuk have developed draft fisheries management plans. Both plans will be submitted to the Pohnpei State and Chuuk State governments, respectively, and to the FSM National Government, specifically to the Department of Resources and Development and to the National Oceans Resources Management Agency to inform the FSM Fisheries Management Plan.

While current and planned activities are helping address the overharvesting of FSM nearshore fisheries, enforcement remains a critical challenge within each of the FSM states. While well-intentioned, many of the state marine resource agencies and enforcement divisions lack sufficient human and technical capacity and resources (funding and equipment) to enforce existing nearshore fisheries and marine protected areas legislation and regulations.

One mechanism that is proving effective around the FSM is collaborative enforcement teams that include representatives from communities, non-governmental organizations, and other state agencies not normally involved in enforcement activities. For example, in 2014 Kosrae state created a Conservation and Enforcement Taskforce comprised of five state government agencies and non-governmental organizations. To support the establishment of joint-enforcement teams, the *Guide to Support Development of Collaborative Enforcement Plans* was developed. This Guide emerged from previous efforts to build enforcement capacity throughout Micronesia and was developed with input from the following groups: Pacific Islands Managed and Protected Areas Community, the Guam Department of Aquatic and Wildlife Resources, Pew Charitable Trusts, Rare, Inc., the US National Oceanic and Atmospheric Administration's National Marine Sanctuaries Program, MCT and several other local partners.

#### 4.0 Climate Change Adaptation Interventions and Impacts

#### 4.1 MCT and Current Projects

Established in 2002, the Micronesia Conservation Trust (MCT) supports biodiversity conservation, climate change adaptation, and related sustainable development for the people of Micronesia. MCT accomplishes this by providing long-term, sustained funding through grants and capacity-building programs that encourage and enable people to adopt sustainable and appropriate solutions to local environmental challenges. The MCT is a private corporation with a governing board of 9 members, including members from international, regional national, state, and municipal governments, NGOs, business, financial and academic institutions.

Vision: Enduring partnerships that conserve our land and sea to improve quality of life for communities across Micronesia

Mission: We build partnerships, raise and manage funds, make grants, influence policy, and provide conservation and financing expertise.

Over the decade, MCT has garnered significant funding to support the FSM (and the rest of the region) in the establishment of community protected areas, livelihoods projects and projects to support communities to adapt to climate change stressors. Below is a list of current projects at MCT that support MPAs, protected areas, fisheries and climate change adaptation:

Table 6: Projects Currently Being Implemented by MCT to support PAN/Fisheries

Name of project	Start and end date	Donor	Locatio n	Budget	Summary
Enhancing Monitoring, Surveillanc e, and Control on Ant Biosphere Reserve in Pohnpei, FSM	October 01, 2016- Septemb er 30, 2017	Margaret A. Cargill	Ant Atoll, Pohnpe i, FSM	\$32,400	This project focuses on effective management of the Ant Biosphere Reserve through improved enforcement of the area. Lack of enforcement has been identified as one main factor that imposes threat on the biosphere. Improving Ant's monitoring, surveillance, and control measures/activities can ensure enforcement of such measures and strengthening management/protection of the biosphere. With this project, enforcement training will be conducted for the Ant Rangers and outreach and awareness activities on Ant management in targeted fishing communities

					around Pohnpei.
Mobilizing MPA Communiti es to Increase Adaptive Fisheries Manageme nt Capacity in Pohnpei	October 01, 2016- Septemb er 30, 2017	Margaret A. Cargill	Madole nihmw, Kitti, and U Pohnpe i, FSM	\$43, 987.90	This project is to conduct data collection trainings, management effectiveness workshops, consultation meetings to expand their knowledge and understanding of fish landing at 3 MPA communities in Madolenihmw, U and Kitti municipalities. Such trainings and workshops aim to identify main threats on MPAs and appropriate management measures to take to minimize/prevent threats. Analysis will be conducted to determine the best used fishery management practices at the municipal level and incorporate such practices into the statewide fishery management plan.
Supporting Depehk Takaiou and Lenger MPSA as Model Sites in Pohnpei, FSM	October 01, 2016- Septemb er 30, 2017	Margaret A. Cargill	Depehk /Takaio u MPA and Lenger MPA, Pohnpe i, FSM	\$38,400	This project is to improve the overall monitoring and protection of the Depehk/Takaiou and Lenger MPAs with evaluations to determine any fluctuations in fish population; a component of the project is a training for communities (conservation officers) to increase knowledge and capacity in implementing their monitoring, surveillance and enforcement efforts
Expanding science to manageme nt framework s for coral reef ecosystem s across Micronesia	October 01, 2016- Septemb er 30, 2018	NOAA	Target to impact MPAs in the FSM (and other jurisdict ions in Micron esia)	\$600,000 funded; \$600,000 matched	The project is to collect data on marine ecosystem conditions, socioeconomic factors, and fisheries and analyze the results to produce concrete management recommendations; supporting improved fisheries management, building local capacity to implement and evaluate management strategies to respond to climate change impacts, and strengthening the management of protected areas and PANs in Palau, FSM, and RMI.
Assessing and building adaptive capacity to address climate change impacts on	Sept 1 <sup>st</sup> , 2016 – August 31, 2018	NOAA/Un iversity of Hawaii	All 4 states of the FSM	\$83,623. 12	This project is collecting and integrating data on the social adaptive capacity of fishing communities with existing fisheries, ecological, and climate data. If supported, it is providing one of the first examples of how to integrate social and ecological data to support the resilience of fisheries and fishing communities in Micronesia. It is providing a robust analysis of vulnerability and resilience to inform the

fishing communiti es and fisheries resources in Micronesia					development and refinement of fisheries management and climate adaptation plans. The recommendations will inform the following: community-based ecosystem approach to fisheries management plans and Marine Conservation Areas in the FSM.
Building the Resilience of Communiti es and their Ecosystem s to the Impacts of Climate Change in Micronesia and Melanesia	May 1 <sup>st</sup> , 2015 – April 30 <sup>th</sup> , 2018	Federal Ministry for the Environm ent, Nature Conserva tion and Nuclear Safety (BMU) Germany	Target vulnera ble commu nities through out FSM (and other jurisdict ions)	MCT portion: \$1,132,1 07.25	The project is helping people on target vulnerable islands to understand climate risks, strengthen their adaptive capacity, and work with decision makers to identify and prioritize adaptation strategies. The project is exploring the economics and socio-cultural aspects of local and regional adaptation efforts, and investigate measures to quantify and reflect on the effectiveness of adaptation. Lessons learned will be disseminated through innovative partnerships and networks. This will in turn inform local and national adaptation strategies, and contribute to global guidelines. The project focuses on the environment and ecosystem services as the foundation for resilient island communities and livelihoods, providing multiple benefits through better management, at scale, of island and coastal natural resources.
Micronesia Challenge: Sustainabl e Finance Systems for Island Protected Area Manageme nt project funded by the Global Environme nt Facility (GEF 4)	February 2011 – January 2015	The United Nations Environm ent Program me (UNEP)	Target to impact MPAs in FSM (and other jurisdict ions in Micron esia)	\$5,454,5 45 funded \$13,921, 455 Co- financed/i n-kind matching	The project provided critical enabling support to the Micronesia Challenge (MC). The proponents of the MC were the Chief Executives of the Republic of the Marshall Islands (RMI), the Federated States of Micronesia (FSM), and the Republic of Palau (RP), who in collaboration with the two United States (US) Territories of Guam and the Commonwealth of the Northern Mariana Islands (CNMI), make up the five Micronesia Challenge States. They announced to the international community that the MC aimed to undertake an expanded commitment to preserve their marine and terrestrial environments through: "effectively conserving at least 30% of the near-shore marine and 20% of the terrestrial resources across Micronesia by 2020." This GEF project will directly support the development and adoption of sustainable finance mechanisms for

					Protected Areas in MC States. Sustained investment is critical to success. Establishing and sustaining a representative network of protected areas through putting in place legal frameworks, building and maintaining capacity for enforcement of legal frameworks, and develop capacity in science-based Protected Area assessment, management and monitoring, cannot be achieved in the absence of sustainable financing. The objective of this project therefore, is to establish sustainable finance systems and policies to provide long-term core resources to support Protected Area Networks that are well coordinated within and between the three country proponents of the Micronesia Challenge.
Supporting More Effective Natural Resource Manageme nt in Micronesia	January 1 <sup>st</sup> , 2016 – January 31 <sup>st</sup> , 2019	The David and Lucile Packard Foundatio n	Kitti, U, Pohnpe i wide	\$350,000	This project, in conjunction with a grant from the Margaret A. Cargill Foundation, is to improve the health of nearshore marine ecosystems through more effective fisheries management. Activities under this project currently include: continuing the Ahi Mour, Ahi Pwukoah community-based outreach and behavior change communications campaign aiming to reduce overharvesting and improve compliance to fisheries regulations and notake zones, continue to fund scientific fisheries research to support management decision making and supporting the continued engagement of lawmakers, fishers, and communities to develop, adopt, and/or improve compliance to fisheries regulations, develop municipal level fisheries management plans for Kitti and U municipalities (in Pohnpei). In U, this project also recently supported a participatory 3-Dimensional Mapping workshop for U Municipality to support the U Community and stakeholders in sustainable planning and management of terrestrial, freshwater, and marine resources.

# **4.2 Partner Agencies**

MCT has a long and well-established relationship with many partner organizations locally, regionally and internationally. Below is a list of those organizations that will be engaged in the implementation of this project.

Table 7: Partner Organizations

Organization	Location and Type	Contributed Value/Role in Project	Examples of Programs
Kosrae Conservation and Safety Organization	Kosrae State/NGO	Long-standing relationships with communities in the project areas, ongoing engagement in protected area and natural resource management, facilitation of LEAP process, implementation and execution of climate change adaptation actions and projects. Potential executing partner.	Community awareness raising, facilitating community resource management planning and project implementation/execution. Habitat rehabilitation and Protected areas network coordination. Comanagement of the Utwe-Walung UNESCO Biosphere Reserve.
Yela Environmental Landowners Association	Kosrae State/NGO	Representing landowners at one of the potential project areas, on-going engagement in protected area and natural resource management, development of forest stewardship plan, implementation and execution of climate change adaptation actions and projects. Potential executing partner.	Forest inventory, management of YELA conservation easement area, resource monitoring and climate change adaptation and resource conservation actions.
Conservation Society of Pohnpei	Pohnpei State/NGO	Long-standing relationships with communities in the project areas, ongoing engagement in protected area and natural resource management, facilitation of LEAP process, implementation and execution of climate change adaptation actions and projects. Potential executing partner.	Community awareness raising, facilitating community resource management planning and project implementation/execution. Habitat rehabilitation and Protected areas network coordination. Comanagement of the Ant Atoll UNESCO Biosphere Reserve.
Chuuk Women's Council	Chuuk State/NGO	Long-standing relationships with communities in the project areas, ongoing engagement in protected area and natural resource management, facilitation of LEAP process, implementation and execution of climate change adaptation actions and projects. Umbrella organization of community women's groups. Potential executing partner.	Community awareness raising, facilitating community resource management planning and project implementation/execution. Habitat rehabilitation and Protected areas network coordination.
Chuuk Conservation Society	Chuuk State/NGO	Long-standing relationships with communities in the project areas, ongoing engagement in protected area and natural resource management, facilitation of LEAP process,	Community awareness raising, facilitating community resource management planning and project implementation/execution. Habitat

		implementation and execution of climate change adaptation actions and projects. Potential executing partner.	rehabilitation and Protected areas network coordination.
Yap Community Action Program	Yap State/NGO	Long-standing relationships with communities in the project areas, ongoing engagement in protected area and natural resource management, facilitation of LEAP process, implementation and execution of climate change adaptation actions and projects. Potential executing partner.	Community awareness raising, facilitating community resource management planning and project implementation/execution. Habitat rehabilitation and Protected areas network coordination.
Wa'agy	Yap State/NGO	Long-standing relationships with communities in the project areas, ongoing engagement in protected area and natural resource management, facilitation of LEAP process, implementation and execution of climate change adaptation actions and projects. Potential executing partner.	Community awareness raising, facilitating community resource management planning and project implementation/execution. Habitat rehabilitation and Protected areas network coordination.
Island Food Community of Pohnpei	Pohnpei State/NGO	Long-standing relationships with communities in the project areas, implementation and execution of climate change adaptation actions and projects with particular focus on food security and nutrition, promotion of the growing, harvesting and consumption of local foods. Potential executing partner.	Community awareness raising, training on climate smart agriculture, food processing and nutrition.
Marine Environment Research Institute of Pohnpei	Pohnpei State/NGO	Builds capacity in sustainable alternative livelihoods and conservation activities. Conducts climate change and fisheries outreach and education with local communities and entrepreneurs. Potential executing partner.	Development of sustainable and climate smart aquaculture throughout the region.
Kaday Community & Cultural Development Organization	Yap State/NGO	Long-standing relationships with communities in the project areas, ongoing engagement in protected area and natural resource management, facilitation of LEAP process, implementation and execution of climate change adaptation actions and projects. Potential executing partner.	Community awareness raising, facilitating community resource management planning and project implementation/execution. Habitat rehabilitation and Protected areas network coordination.

Yap Institute of Natural Science	Yap State/NGO	Dedicated to the idea of maintaining indigenous integrity through wise sustainable use of local resources, and the search for a valid ethnoecological lifestyle in the Yap islands ecosystem. Potential technical advisory role.	Fruit bat surveys, studying the feasibility of mariculture for Micronesia, reintroducing sailing canoes as commercial fishing vessels
University of Guam Marine Lab (UOGML)	Guam/University	Standardizes coral-reef monitoring across main islands in RMI and FSM	Facilitating monitoring efforts while training local partners on field techniques, database generation, and taxonomy
Palau International Coral Reef Center (PICRC)	Republic of Palau/NGO	Provides research, science and technical support for local organizations and communities across Micronesia. Technical advisory role, particularly around resource monitoring and knowledge management.	Long-term monitoring around Palau and at all marine protected areas (MPAs). Database development and maintenance.
RARE	International NGO	Specializes in social marketing and effective communications for conservation. Technical advisory role.	Building management and technical capacity to test site-level solutions from campaigns that incentivize long term support of MPAs
The Nature Conservancy (TNC) Micronesia Program	International NGO	Empowers regional and local conservation organizations/agencies to be successful in direct conservation action through trainings and capacity building support	Strengthening local partners' capacity at priority sites to undertake ridges to reef and climate change resiliency planning

#### 4.3 The Micronesia Challenge

In 2006, the FSM joined the Republic of the Marshall Islands, the Republic of Palau, the Commonwealth of the Northern Mariana Islands, and the U.S. Territory of Guam in declaring the Micronesia Challenge. The Micronesia Challenge is a regional effort to effectively conserve and manage at least 30 percent of near-shore marine resources and 20 percent of terrestrial resources across Micronesia by 2020. The Micronesia Challenge was a catalyst for creating a regional web of mutually reinforcing projects, programs, and peer-learning networks to improve the management and ecosystem condition of the natural resources Micronesians rely on. Reflecting the region's diverse resource tenure systems and traditional management practices, national and sub-national government agencies with policy, regulatory, and enforcement mandates are partnered with non-governmental organizations (NGOs) with conservation and community outreach and mobilization skills to work with communities and traditional leaders to manage resources, conserve biodiversity, and increase ecosystem and community resilience to climate change. International universities, institutes, and conservation organizations provide scientific knowledge and support, while regional peer-learning networks connect resource

managers and NGOs from across the Micronesia Challenge, functioning as capacity building and knowledge sharing platforms.

Towards this goal of the Micronesia Challenge, in the last decade, government and non-government partners across the FSM have championed the creation of new terrestrial and marine protected areas. Effective protected areas result in more resilient ecosystems, better able to withstand the impacts of climate change and MPAs have proven to be one of the best ways to protect diverse and healthy marine ecosystems and coral reef communities. The FSM National and State governments and their numerous partners are also working towards sustainable financing for protected areas. This includes the FSM's Micronesia Challenge Endowment Fund sub-account that was established as a result of FSM's commitment to the Micronesia Challenge, administered by MCT to support protected area management through contributions and investments. As of December 30th, 2016, this Endowment was valued at just over \$4,66700.00. For more information on the Micronesia Challenge, see Appendix 1.

#### 4.4 Importance of Protected Areas Networks to Alleviate Climate Change Stressors

Protected areas serve a significant role in the defense of marine ecosystems against climate change stressors. However, if protected areas are weak or the regulations not enforced, the expected benefits will be fewer, or may not materialize<sup>45</sup> at all. MPA's cannot fully address the problems in the absence of other, supporting measures. Therefore, sound fisheries management practices, enforcement of MPA rules and regulations and community decision-making and empowerment are each fundamental to the success of MPA systems<sup>46</sup>. Although small-island nations have little control over greenhouse gas emissions from developed nations, they can increase their resilience by managing their local resources to enhance the ecosystem services that the reefs provide. Ensuring and maintaining healthy coral reef ecosystems is an essential climate change adaptation strategy for FSM as most of the population lives along the coasts and therefore a vulnerable to the impacts of climate change.

Under the Convention on Biological Diversity and Sustainable Development Goal 14, coastal nations have committed to protecting 10% of their waters by the year 2020. Unfortunately, the world is falling short. As of 2015, only 1,6% of the oceans have been given full protection with another 1.9% promised protection<sup>47</sup>. Recent research suggests that the 10% target should be raised to 30% to safeguard marine ecosystems in the long run. It is therefore vital to accelerate the implementation of MPA's as part of an

<sup>&</sup>lt;sup>45</sup> Chollett I, Mumby PJ, Cort'es J (2010) Upwelling areas do not guarantee refuge for coral reefs in a warming ocean. Mar Ecol Prog Ser 416:47–56.

<sup>&</sup>lt;sup>46</sup> Roberts et al. (2017). *Marine reserves can mitigate and promote adaptation to climate change* (www.pnas.org/cgi/doi/10.1073/pnas.1701262114)

<sup>&</sup>lt;sup>47</sup> Lubchenco J, Grorud-Colvert K (2015) OCEAN. Making waves: The science and politics of ocean protection. Science 350:382–383

## integrated strategy of climate mitigation and adaptation, essentially aligning United Nations targets for biodiversity protection and emissions reduction<sup>48</sup>.

In the face of climate change, in addition to reducing gas emissions, aggressive and urgent steps are required to boost the resilience of ecosystems to safeguard their wildlife and protect and enhance their capacity to supply ecosystem services and protection for the people who depend on them. Properly managed fisheries are vital to a sustainable, healthy, and affordable future for local populations. To this end, marine protected areas<sup>49</sup> (MPAs) have proven one of the most effective measures to maintain diverse and healthy reef communities. Scientists in the region suggest that prioritizing the management of MPAs and fisheries will best preserve the underlying trophic relationships responsible for the ecosystem services that coral reefs provide to Micronesian societies<sup>50</sup>. They are also one of the most practical and cost-effective strategies available<sup>51</sup>. **Moreover, extensive MPA networks can help mitigate climate change through multiplication of biological responses to protection<sup>52</sup>.** 

In a recent publication, Roberts et al (2017) analyzed over 100 publications to examine the role of MPA's in ecosystem health and resilience for five key predicted impacts of climate change. Below is a summary of their findings:

1. Ocean acidification: Oceans have absorbed almost one third of human C02 emissions<sup>53</sup> causing surface layers to be significantly more acidic (some estimates at 26%) since preindustrial times. Acidification is a major threat to marine ecosystems affecting plankta and reef-building taxa such as molluscs, corals and algae<sup>54</sup>. Protected areas can help rebuild certain fish populations that play a significant role in the marine inorganic carbon cycle through the excretion of high-

<sup>&</sup>lt;sup>48</sup> Roberts et al. (2017). *Marine reserves can mitigate and promote adaptation to climate change* (www.pnas.org/cgi/doi/10.1073/pnas.1701262114)

<sup>&</sup>lt;sup>49</sup> In this proposal, marine protected areas (MPAs) are defined as any clearly-delineated marine managed area that contributes to protection of natural resources in some manner. They include, but are not limited to, areas with a variety of regulations including marine reserves (areas of ocean that are protected from extractive and destructive activities) and areas with fisheries restrictions upon gear, species, size and access. They also include areas with different governance systems, including government and community managed marine areas.

<sup>&</sup>lt;sup>50</sup> Houk et al. (2015). The Micronesia Challenge: Assessing the Relative Contribution of Stressors on Coral Reefs to Facilitate Science-to-Management Feedback.

<sup>&</sup>lt;sup>51</sup>Roberts et al. (2017). *Marine reserves can mitigate and promote adaptation to climate change* (www.pnas.org/cgi/doi/10.1073/pnas.1701262114)

<sup>&</sup>lt;sup>52</sup>Roberts et al. (2017). *Marine reserves can mitigate and promote adaptation to climate change* (www.pnas.org/cgi/doi/10.1073/pnas.1701262114)

<sup>&</sup>lt;sup>53</sup> Intergovernmental Panel on Climate Change (2013) Climate change 2013: The physical science basis. Contribution of Working Group I to the Fifth Assessment Report of the Intergovernmental Panel on Climate Change, eds Stocker TF, et al. (Cambridge Univ Press, Cambridge, UK).

<sup>&</sup>lt;sup>54</sup> Nagelkerken I, Connell SD (2015) Global alteration of ocean ecosystem functioning due to increasing human CO2 emissions. Proc Natl Acad Sci USA 112:13272–13277.

- magnesium calcite crystals that then act as a first line of defense against reduced saturation states caused by acidification<sup>55</sup>.
- 2. Sea-level rise: Thermal expansion and increased meltwater from terrestrial ice caps have increased the volume and sea level of the world's oceans. As was outlined above (see section 2.0), sea level rise in the FSM has averaged 11 mm per year since 1993. Intact coastal wetlands, mudflats, and biogenic reefs offer protection against rises in sea level, leading to increasing momentum for ecosystem-based adaptation to safeguard people, infrastructure, and property against adverse climate change impacts<sup>56</sup>.
- 3. *Intensification of storms:* Warmer waters will drive more intense storm systems that will cause more severe flooding and inundation to coastal communities. Protected areas can reduce loss, damage, and degradation, thereby promoting intact habitats that offer coastal defense, recover after extreme events and enhance human livelihoods. Moreover, the protection of coastal habitats often offers a more cost-effective solution than habitat restoration or engineering solutions after large events<sup>57</sup>.
- 4. Shifts in species distribution: Climate change is expected to create a global diaspora of wildlife. Uneven warming and salinity will affect ocean currents that will, in turn, influence the distribution of taxa and marine ecosystems. Redistribution of species towards more temperate waters may reduce diversity in tropical and subtropical regions. Regionally networked protected areas can provide 'stepping stones' for dispersal, safe 'landing zones' for colonizing species and possible refugia for those unable to move. By increasing reproductive output, protected areas increase ecologically meaningful dispersal distances, improving population connectivity as well as promoting genetic diversity by increasing population sizes and broadening the selective environment<sup>58</sup>.
- 5. Decreased productivity and oxygen availability: Climate change is warming the average temperature of the ocean and decreasing oxygen levels. Surface warming increases stratification and can reduce mixing, nutrient availability, and primary

<sup>55</sup>Morse W, Andersson J, Mackenzie T (2006) Initial responses of carbonate rich shelf sediments to rising atmospheric CO2 and "oceanacidification":Roleof high Mg-calcites. Geochim Cosmochim Acta 79:5814–5830.

<sup>&</sup>lt;sup>56</sup> Roberts et al. (2017). *Marine reserves can mitigate and promote adaptation to climate change* (www.pnas.org/cgi/doi/10.1073/pnas.1701262114)

<sup>&</sup>lt;sup>57</sup>Roberts et al. (2017). *Marine reserves can mitigate and promote adaptation to climate change* (www.pnas.org/cgi/doi/10.1073/pnas.1701262114)

<sup>&</sup>lt;sup>58</sup>Roberts et al. (2017). *Marine reserves can mitigate and promote adaptation to climate change* (www.pnas.org/cgi/doi/10.1073/pnas.1701262114), Roberts CM, et al. (2010) Guidance on the size and spacing of Marine Protected Areas in England (Natural England, Peterborough, UK), Commissioned Report NECR037, and Castilla JC, Campo MA, Bustamante RH (2007) Recovery of Durvillaea antarctica (Durvilleales) inside and outside Las Cruces Marine Reserve, Chile. Ecol Appl 17:1511–1522.

production<sup>59</sup>. Fisheries productivity is also declining as a result of the warming and dissolving oxygen. Effectively managed protected areas play well-understood roles in supporting fishery management, rebuilding exploited stocks and degraded habitats, increasing production, and facilitating replenishment of fishing grounds<sup>60</sup>. By extending population age structures, they reduce the spatial and temporal variability of population replenishment and increase resilience<sup>61</sup>.

Therefore, the cumulative effects of protected areas in building marine ecosystem resilience to climate change stressors cannot be understated. Protected areas:

- Limit direct anthropogenic stressors thus enabling species to recover abundance, biomass, diversity, age structure, and reproductive output along with enabling habitats to recover complexity. Larger populations are more resistant to extinction on local, regional and global scales because there is a greater buffer against decline and higher reproductive output<sup>62</sup>.
- Enhance the potential of species to respond to changing conditions and sudden mass mortalities by increasing the change of survival as consequence of more diverse populations and by protecting larger, more fertile animals, thereby promoting recovery<sup>63</sup>.
- Limit direct pressures thereby giving ecological communities the best chance to develop and adapt to changing conditions in ways that maintain function and structure<sup>64</sup>.
- Protect fish populations. With the marked declines in the presence of herbivore fish, a vital component of any healthy coral reef ecosystem, protected areas help to increase their presence. As microalgae is generally less sensitive to changes in the environment such as temperature or sediment levels, they thrive and grow quickly, having the potential to overwhelm and suffocate coral. Herbivores keep the ecosystems functioning by consuming the algae, limiting its density and therefore protecting the coral from overpopulation and possible disease. This provides an important balance in the ecosystem and strengthens the reefs

<sup>&</sup>lt;sup>59</sup> Hoegh-Guldberg O, Bruno JF (2010) The impact of climate change on the world's marine ecosystems. Science 328:1523–1528.

<sup>&</sup>lt;sup>60</sup> Roberts CM, Hawkins JP (2012) Establishment of fish stock recovery areas (European Parliament, Brussels, Belgium), IP/B/PECH/IC/2012-053

<sup>&</sup>lt;sup>61</sup> Hsieh CH, et al. (2006) Fishing elevates variability in the abundance of exploited species. Nature 443:859–86

<sup>&</sup>lt;sup>62</sup>Roberts et al. (2017). *Marine reserves can mitigate and promote adaptation to climate change* (www.pnas.org/cgi/doi/10.1073/pnas.1701262114)

<sup>&</sup>lt;sup>63</sup> Bernhardt JR, Leslie HM (2013) Resilience to climate change in coastal marine ecosystems. Annu Rev Mar Sci 5:371–392.

<sup>&</sup>lt;sup>64</sup> Roberts et al. (2017). *Marine reserves can mitigate and promote adaptation to climate change* (www.pnas.org/cgi/doi/10.1073/pnas.1701262114)

resilience and chances of recovery from climate change impacts such as coral bleaching events.

The difficulties that Pacific island nations have in resourcing effective MPA and fisheries regulation enforcement efforts, and thus achieving the climate change adaptation benefits that are possible, were highlighted in a recent study of the risks to reef, stating that:

Marine Protected Areas require day-to-day management and enforcement to effectively protect reef resources, yet many [nations] lack the economic resources and staff for effective

management. Governments, donors, NGOs, and the private sector should provide financial and political support to help MPAs build needed capacity, both in terms of equipment (e.g., boats and fuel) and adequately trained staff<sup>65</sup>.

Building capacity for reef management and law enforcement among local communities, agencies and organizations can directly benefit reef resources.

#### 4.5 Progress towards Protected Areas Networks in the FSM

Across the FSM, MCT and government, NGO and community partners have worked closely together (through participatory processes and consultation) to establish more than 50 state, municipal, community legislated and/or traditionally declared protected areas covering a wide range of marine, terrestrial, and atoll ecosystems. The national government is considering a draft National Protected Network **Policy Framework** Areas developed in 2015 (NPANPF) in



cooperation with MCT and partners. This framework outlines a transparent, fair, and efficient system governing the designation and operation of a nationwide protected areas network, inclusive of state-level protected areas networks in Yap, Chuuk, Pohnpei, and Kosrae. This nationwide network is designed to facilitate the national government's delivery of assistance to its states in the protection of significant areas of biodiversity, key habitats, and other valuable resources. The NPANPF establishes procedures for the management entities of protected area sites to apply to join the protected area management network and outlines the

\_

<sup>&</sup>lt;sup>65</sup> Burke L, Reytar K, Spalding M and Perry A (2011) Reefs at Risk Revisited. World Resources Institute, Washington D.C.

benefits of membership in the national network, including access to long-term and sustained technical and financial assistance.

The FSM's NPANPF is designed to augment efforts at the state, municipal, and community levels throughout the country to achieve conservation and climate change adaptation goals, which broadly reflect the country's participation in the Micronesia Challenge, the United Nations Convention on Biological Diversity, and the United Nations Framework Convention on Climate Change. Funding for the operation of the NPANPF will come from a combination of national government allocations, state financial and inkind support, and investment earnings from the FSM's Micronesia Challenge Endowment Fund.

Also in 2015, MCT and the FSM Department of Resources and Development prepared a companion document to the NPANPF: the associated Country Program Strategy (CPS) with guidelines and procedures for the disbursement of investment earnings from the FSM's Micronesia Challenge Endowment Fund. The strategies and procedures for dispersing these earnings described in the document are intended to support the operation of the FSM's protected areas network. The government of the FSM must adopt protected area laws as a prerequisite for withdrawing funds as is required by the main donors (The Nature Conservancy, Conservation International and Global Environmental Facility-UNDP) to the MC endowment fund. Moreover, MCT cannot release any of the funds to the states, even if all the four states have adopted PA laws, until the FSM officially endorses the NPANPF.

The FSM PAN Policy Framework is currently being reviewed by the FSM Department of Resources and Development and the FSM Department of Finance. These reviews are expected to be completed by August 30<sup>th</sup>, 2017 and will be forwarded to the President's Office for adoption. Additionally, FSM's GEF5 Ridge to Reef Project, focuses on establishment and strengthening sustainable land management and protected areas networks, including calling for the adoption of the NPANPF. The FSM Department of Resources and Development is the executing agency for the GEF5 Ridge to Reef Project and therefore is making adoption of the NPANPF a priority. It is expected that this policy is adopted before inception of this Adaptation Fund Program.

The FSM national government has the crucial role and responsibility of providing coordinated technical and financial assistance to support state-level resource management activities. Per the constitution of the country however, the FSM states each have sole jurisdiction and resource management authority for the nearshore marine and terrestrial areas within their borders. Therefore, each state has its own set of resource management agencies, policies, and legislation. To establish a fully functioning national protected areas network, each state is developing its own state protected areas management network that will link up to the national network.

**FSM State PAN Laws**: The FSM states of Pohnpei and Kosrae already have legislation in place for their state protected areas. Chuuk and Yap have limited jurisdiction over most terrestrial and near-shore marine resources, as most land and coastal areas in these

states are either privately or community owned. In Yap, government agencies, non-governmental conservation and resource management groups, and community members created a community-managed network of protected areas in 2015. Additional consultation and design is still required to establish a state-recognized network of protected areas in Yap. Similarly, in Chuuk multiple municipalities have legally recognized protected areas, and the state recently adopted legislation creating the first state recognized protected area (Kuopw).

During 2016 and 2017, MCT and its partners conducted state-level consultations to inform the design of protected areas networks in Yap and Chuuk that are staterecognized, and therefore eligible for government technical and financial assistance, while respecting the existing system of private resource tenure in these states. As is outlined above, the main incentive for the states of Yap and Chuuk to adopt their protected areas laws is that it is a prerequisite to withdraw funds from the MC endowment fund. The FSM and the states are also aware of and keen to meet their commitments to the UN Convention on Biological Diversity (protected areas and Aichi Targets), another incentive for them to officially adopt the policies and legislation required for them to meet those UN requirements.

Chuuk PAN Law – the Chuuk PAN Bill is on the Chuuk Legislative calendar and is being considered in this current session of the legislature. The proponents of the bill, including Speaker Innocente Oneisom and Representative Wisney Nakayama of Chuuk State Government, recently communicated to MCT that the bill will be up for discussion on Monday August 7<sup>th</sup>. There is strong support for this bill with members of the Chuuk Legislature and they expect to pass the bill at this current session.

Yap PAN Law – the Yap PAN bill has been reviewed by the Governor's Office and all relevant departments. A final copy of the bill will be transmitted to the Yap Legislature during the week of August 7<sup>th</sup>. MCT has had two meetings with the full membership of the Yap Legislature who have all promised they will support and pass the bill. It is expected that the bill to be passed no later than September 2017.

#### 4.6 Community Based Management and Adaptation Action Planning in the FSM

In the FSM, local communities play a leading and integral role in managing coastal and marine resources in cooperation with local government agencies. Community-based adaptation that involves stakeholders throughout FSM must be consistent with the traditional community values prominent in Micronesian culture. This approach is vital to the success of the overall ability of the FSM to adapt to the effects of climate change. Climate risk management in FSM is likely to be most successful if planned and designed with a motivated community. This happens by spending time working with local communities and their leaders, forming partnerships with local stakeholders and non-governmental organizations, and involves a planning structure that involves landowners and those with land use rights. When the community most affected by climate change is involved in designing the tools to manage climate risk, the likelihood that adaptation steps will be successfully implemented is increased significantly.

In 2010, natural resource managers who support community-based management efforts in Micronesia recognized the need to begin incorporating climate change adaptation into community processes such as protected areas development and fisheries management. In response, MCT, in part through the Micronesia Challenge, launched a collaborative initiative to address climate change and prepare for impacts to ecosystems, natural resources, and the communities that depend on them in a meaningful way. MCT and other Micronesia Challenge partners convened natural resource managers, community leaders, climate scientists, and experts from various sectors to determine what a community-based tool should look like. This collaboration resulted in the development of a tool, "Adapting to a Changing Climate: Guide to Local Early Action Planning (LEAP) and Management Planning." This LEAP process of developing and selecting ecosystembased activities is a community-lead process with support and input from experts and facilitators. The decisions that emerge from the process are community-led and driven, as are the actions and strategies selected during the consultations. through facilitation and the use of locally appropriate tools, the communities themselves will drive the selection process of ecosystem-based activities as they engage in the LEAP process. The process provides guidance for informed community-based decision-making. The aim of the tool is to combine local experience and knowledge with key scientific concepts that enable community members to more fully understand complex issues and to make management decisions that increase their chances of success. For more about the LEAP tool, see appendix 2.

Appropriate fisheries and MPA management can reverse current trends for fishers who rely on fishing for both subsistence and income, while at the same time strengthening the coastal ecosystems that protect the islands of Micronesia as the effects of climate change increase. Part of this effective management also involves integrating alternative livelihoods components and tools into existing community planning processes, conservation and climate adaptation efforts to improve the likelihood of their success and sustainability. The Micronesia Conservation Trust envisions promoting sustainable livelihoods in cooperation with the private sector. This includes grooming conservation leaders and professionals while promoting and supporting conservation and climate change adaptation projects to make conservation and effective resource management a reliable way to support families and communities. This management approach to climate change adaptation was recommended in a recent major report on the vulnerability of tropical Pacific fisheries to climate change<sup>66</sup> (see appendix 3 for more detailed information).

At least 54 communities in the FSM have used the LEAP, or aspects of the suite of tools, to establish priority eco based actions to build community resilience to climate change. The LEAP tool is Micronesia's most widely used locally developed mechanism to engage communities in a collaborative process to identify priority climate change impact vulnerabilities and develop and implement specific ecosystem-based activities to address these priority vulnerabilities. In fact, versions of the LEAP have been adapted for use in the Caribbean and elsewhere in the world. Through a combination of outreach, local

<sup>&</sup>lt;sup>66</sup>Pratchett MS et al (2011) In: JD Bell, JE Johnson and AJ Hobday (eds) Vulnerability of Tropical Pacific Fisheries and Aquaculture to Climate Change. Secretariat of the Pacific Community, Noumea, New Caledonia.

planning, and technical assistance, communities develop targeted work plans with actions to reduce the exposure and sensitivity of coastal and marine resources, and build their adaptive capacity to climate change threats and stressors.

#### 5.0 Project/Programme Objectives:

**Project Goal:** The overall goal of the project is to build the ecological, social and economic resilience of communities in the Federated States of Micronesia through practical solutions for reducing community vulnerability to climate change stressors that are already affecting the marine ecosystem on which they depend for subsistence and livelihoods.

To achieve the Project Goal, this project includes the following Objectives:

**Project Objective 1:** Improve protected area management including near-shore marine ecosystems.

**Project Objective 2:** Capacity building and enforcement of regulations for protected areas and near-shore fisheries

**Project Objective 3:** Community-level adaptive capacity to climate change

**Project Objective 4:** Improve Knowledge Management of Protected Areas for Livelihoods and Conservation

**Project Strategy:** The project strategy is to ensure that all four (4) State Governments and the National Government in the FSM have the mechanisms in place to develop and successfully implement a robust nearshore fisheries management and nationwide protected areas network inclusive of proper enforcement and sustainable finance mechanisms. The project strategy is also to provide communities with the resources and support needed to implement successful eco-based adaptation actions to protect their marine ecosystem and increase resilience to climate change impacts.

#### **Box 3: Successful MPAs Reduce Climate Stressors on Marine Ecosystems**

Extensive MPA networks can help mitigate climate change through multiplication of biological responses to protection. There is an urgent need to accelerate the implementation of MPA's as part of an integrated strategy of climate mitigation and adaptation, essentially aligning United Nations targets for biodiversity protection and emissions reduction.

Protected areas serve a significant role in the defense of marine ecosystems against climate change stressors however they cannot solve the problem alone. MPA's that are successful in the protection of the marine ecosystem against climate stressors must include:

- The establishment of national sound fisheries management practices (MPAs and MPA networks, legislation, fisheries plans);
- The enforcement of MPA rules and regulations;
- Support for community-based decision-making and identification of management actions<sup>67</sup>

#### **Program Logic:**

Natural assets or ecosystems under Awareness and ownership of Knowledge management system for protected area management are Protected Areas and ecosystem based adaptation and climate risk reduction adequately protected/rehabilitated processes at local level strengthened adaptation solutions implemented Effective protected area Effective state-level enforcement legislative, institutional and of MPA and nears hare fisheries financial arrangements and support. legis ation regulations Small grants program Effective FSM national Effective effective Effective mechanisms in place for State-level enforcement Repository of spatial Awareness materials protected areas network state protected areas State-level protected area of MPA and nearshore implemented to support and other project prepared and framework implemented networks implemented management entities to receive fisheries legislation community-led ecosystemdata implemented disseminated locally, financial support through the based adaptation actions. regulations improved regionally and national protected areas network. internationally

<sup>&</sup>lt;sup>67</sup> Roberts et al. (2017). *Marine reserves can mitigate and promote adaptation to climate change* (www.pnas.org/cgi/doi/10.1073/pnas.1701262114)

#### **Project / Programme Components, Objectives and Financing:**

Project	Expected Concrete		Expected Outputs	Amount
Components	Outcomes		Expected Outputs	(US\$)*
	Natural assets or ecosystems under protected area	1.1	Set up and initial implementation of effective FSM national protected areas	\$1,000
Protected area management including near-	management are adequately protected/rehabilitated	1.2	Set up and initial implementation of effective state protected areas networks	\$5,000
shore marine ecosystems legislate and fin arrange	through effective legislative, institutional and financial arrangements and support.	1.3	Effective mechanisms in place for State-level protected area management entities to receive financial support through the national protected area network.	\$13,500
2. Capacity building and enforcement of regulations for protected areas and near-shore fisheries	Natural assets or ecosystems under protected area management are adequately protected/rehabilitated through effective statelevel enforcement of MPA and nearshore fisheries legislation regulations	2.1	Improved state-level enforcement of MPA and nearshore fisheries legislation regulations	\$60,000
3. Community-level adaptive capacity to climate change  Strengthened awarenes and ownership of adaptation and climate		3.1	Issue sub-awards through a small grants program to support community-led ecosystem-based adaptation actions.	\$1,500
	risk reduction processes at local level	3.2	Manage the implementation of sub awards to support ecosystem based climate adaptation actions in at least 8 communities	\$325,000
4. Improve Knowledge Management for Protected Areas and Eco-based	Improved Knowledge Management for Protected Areas and Ecosystem based	4.1	An on-line repository of GIS spatial analysis data including MPAs, evaluation reports, press releases and monitoring reports and final workshop outcomes.	\$30,000
Solutions	adaptation Solutions	4.2	Awareness materials on ecosystem based adaptation actions and implementation are	\$13,000

	prepared and disarregionally and interest	seminated locally, ernationally	
5. Project/Programme Exec	ition cost		\$449,148*
6. Total Project/Programme	Cost		\$898,148
7. Project/Programme Cycle Implementing Entity (base =		d by the	\$71,852
Amount of Financing Req	ested:		\$970,00

<sup>\*</sup>Project Execution costs include the funding of 4 State PAN Coordinators as part of Components 1 and 2 @ \$149,818 total. While part of the project execution costs, the funds are inextricably tied to the successful implementation of the first two components.

#### **Projected Calendar:**

Milestones	Expected Dates
Start of Project/Programme Implementation	January 2018
Project/Programme Closing	December 2020
Terminal Evaluation	April 2021



#### PART II: PROJECT / PROGRAMME JUSTIFICATION

**A.** Describe the project / programme components, particularly focusing on the concrete adaptation activities of the project, and how these activities contribute to climate resilience. For the case of a programme, show how the combination of individual projects will contribute to the overall increase in resilience.

## Component 1. Protected area management including near-shore marine ecosystems

Outcome 1: Natural assets or ecosystems under protected area management are adequately protected/rehabilitated through effective legislative, institutional and financial arrangements and support.

The 3 outputs and the activities under this component are designed to result in a fully-functioning and institutionalized system for national and state government support for protected areas networks in Yap, Chuuk, Pohnpei, and Kosrae. As such, activities under this objective will take place at the national and state levels. This component supports climate resilience as it will improve management efforts to restore and maintain ecosystem health across the FSM (see section 4.4 in Part 1).

## Output 1.1: Set up and initial implementation of effective FSM national protected areas network framework and country strategy

Activity 1.1.2 Ensure endorsement of the National Protected Areas Policy Framework (NPAPF) document and the associated Country Program Strategy (CPS)

A national protected areas policy framework (NPAPF) and an associated country program strategy (CSP) are essential to the creation and overall management of the protected areas networks in the FSM. The framework outlines a transparent, fair, and efficient system governing the designation and operation of a nationwide protected areas network, inclusive of state-level protected areas networks in Yap, Chuuk, Pohnpei, and Kosrae and establishes procedures for the management entities of protected area sites to apply to join the protected area management network and outlines the benefits of membership in the national network, including access to long-term and sustained technical and financial assistance. The associated country program strategy outlines the guidelines and procedures for the disbursement of investment earnings from the FSM's Micronesia Challenge Endowment Fund. Therefore, the first activity of this project is to ensure that these documents, currently under consideration by the FSM National Government (Department of R&D), are endorsed. MCT and the Program Manager will hold meetings with key government officials to ensure these documents are endorsed.

# Activity 1.1.3: Develop the National Operations Manual based on the FSM NPAPF and the CPS to detail the roles, responsibilities, functions, and activities for the protected areas network that includes the financial mechanism.

To ensure the successful implementation of the protected areas network, this activity will entail the development of a National Operations Manual. The manual will be developed by the Project Manager in collaboration with MCT and appropriate government entities. The manual will be based on the details as established in the NPAPF and the CPS. The purpose of the manual is to help guide government entities, protected area management entities and communities to develop and sustain productive and successful implementation of the protected areas network, to document procedures and policies; to provide policies for fiscal management and procedures; and to serve as a reference for questions and problems as they arise in the day-to-day operations of the protected areas network. The operations manual will be the authoritative guidebook on the overall operation of the network.

# Activity 1.1.4: Test and implement the process by which management entities of state protected areas apply to join the national protected areas management network.

As outlined in the national protected areas policy framework, sites that are legally recognized by a State Government as a refuge, protected area, or preserve and have a management plan as described in the policy itself can automatically acquire PAN site status upon the request of the Governor of that state. Once the State PAN Coordinator determines an application meets the policy criteria, they then submit the application to the National PAN Coordinator/FSM Department of Resource and Development for review and inclusion in the network. Full procedures are outlined in the NPAPF. This activity will

entail the first applications and procedures for approval of at least 8 protected areas leading to their successful inclusion in the established protected areas network.

#### Output 1.2: Set up and initial implementation of effective state protected areas networks

# Activity 1.2.1: Identify/hire State Protected Areas Network Coordinators as full-time state government employees within the appropriate government agencies in Yap, Chuuk, Pohnpei, and Kosrae.

The selection criteria and process for selecting State PAN Coordinators is to be at the discretion of State Governments and the process will be implemented with the support of MCT and the Project Manager. Once selected, each Coordinator will operate in accordance with all applicable state legislation, regulations, and policies regarding protected areas set within the state. Coordinators will be hired for 2 years within the project timeframe. During national consultations for the project, all state governments committed to making these roles permanent government positions at project completion. Coordinators will undertake the following activities to support the protected areas networks member sites within state borders:

- In collaboration with MCT, the Program Manager and the state government, responsible for developing a work plan inclusive of a knowledge management plan for the Coordinator position.
- Responsible for the start-up and initial implementation of protected areas networks of the state
- Responsible for collecting and review all Applications from Applicants within the respective state against the criteria in the NPAPF, applicable state laws or policies, and provide feedback to applicants/management entities
- As required, provide access to technical and capacity building assistance to applicants to strengthen applications
- Submit all Applications that meet the criteria of the policy to the FSM Department of Resources and Development
- Provide access to technical assistance as requested by Management entities within the state to develop and/or revise as necessary management plans for sites designated as part of the protected areas network
- Review management plans to ensure consistency with this <u>NPAPF</u> regarding the content and criteria for management plans
- Support for improving management effectiveness to management entities
- Support for monitoring and research activities to management entities
- Support for enforcement to management entities
- Collect and compile reports and information about protected areas member sites in the state and provide it to the FSM Department of Resources and Development and MCT

- Provide updates on PAN implementation to the States' Leadership
- Work with State leadership to develop state policies and laws in support of the PAN, including provision of state funds to PAN sites and activities

### Activity 1.2.2: Yap and Chuuk state PAN Law rules and regulations established creating state protected area networks

Kosrae and Pohnpei have established state PAN Laws and associated rules and regulations. Once Yap and Chuuk's draft PAN Laws are passed, it will be necessary to develop the rules and regulations that will effectively create their state protected areas networks. In collaboration with the state entities responsible, the state Coordinator, the Program Manager and MCT will work to establish said rules and regulations.

### Activity 1.2.3: Assist in the initial implementation of state protected area management networks

Along with the roles for the state Coordinators as established in Activity 1.2.1, MCT and the Program Manager will work to support the initial implementation of the state protected areas in all 4 states. This will entail establishing and ensuring relationships with the national protected areas management, other state PAN mechanisms and government entities, the successful joining of at least 8 protected areas to the national network, providing workshops and information sessions on the protected areas networks rules and regulations and associated documents (Activity 1.3.1), and provide technical assistance to access the financial mechanisms associated (Activity 1.3.2) with the establishment of the PAN.

# Output 1.3: Effective mechanisms in place for state-level protected area management entities to receive financial support through the national protected areas network.

# Activity 1.3.1: Implement workshops for participating state entities to ensure understanding of the entire protected areas network through training on: the FSM national protected areas network policy, country program strategy and the national operations manual.

Most management entities are not fully aware of the details of the protected areas network policy or the associated country program strategy. They will be required to understand these documents (including the to be developed national operations manual) to have the means to join the network and access funding. Through this activity, the state Coordinators, the Program Manager, MCT and the state governments/partners will offer workshops in each state to provide all management entities information on the

documents, on the overall protected areas network, on accessing funding, on how to apply for funding through the protected areas network (see Activity 1.3.2), how to apply for funding to implement community based actions under the small grants scheme as part of this project (see Component 3) and to answer questions about any/all of the processes.

## Activity 1.3.2: Test and implement the process by which management entities apply for funding through the national protected areas network

Currently, the states do not receive funding through the PAN network and are not yet able to access the MC endowment funds or other sustainable funding mechanisms. Financing for protected areas currently comes from small projects that do not provide enough guaranteed and/or ongoing and consistent support. Through the establishment of the national PAN network, the states will have access to funding from the MC endowment to ensure sustainable protection of the marine ecosystems. This activity will help management entities of PAN sites submit requests for funding through an Annual Budget Cycle. Management entities can submit requests to fund activities included in their sites' annual workplan. The Technical Committee will then conduct individual reviews and discusses as a group to reach consensus. At this point, the Secretary of Resources and Development will issue instructions to MCT to disburse funding to the sites based on Technical Committee's decisions. This activity will entail the first applications and procedures for approval of at least 5 protected areas receiving sustainable finance and technical support through the national protected areas network.

#### Component 2. Capacity building and enforcement of regulations for protected areas and near-shore fisheries

Outcome 2: Natural assets or ecosystems under protected area management are adequately protected/rehabilitated through effective state-level enforcement of MPA and nearshore fisheries legislation regulations

This component is designed to support state-level efforts to ensure compliance with MPA and fisheries regulations. This will reduce overharvesting of near-shore fisheries and maintain coral reef and near-shore marine ecosystem health, resilience to climate change and food security within the FSM.

## Output 2.1 Improved state-level enforcement of MPA and nearshore fisheries legislation regulations

# Activity 2.1.1: Provide training in each state on existing legislation and any newly adopted regulations and associated activities, such as marine protected area management and collaborative enforcement, to improve enforcement capacity.

Protected areas can promote adaptation to climate change but effectiveness requires proper management and enforcement. Currently state marine resource agencies and enforcement divisions lack sufficient human and technical capacity to enforce rules and regulations. Through this activity, the state Coordinators, the Program Manager, MCT and the state governments and other partners will offer workshops in each state to engage at least 70% of the 100 marine conservation enforcement officers in the FSM through training on existing legislation, newly adopted regulations, associated activities and the collaborative enforcement mechanism. An increase in enforcement officer knowledge and skills on established rules and regulations will lead to increased citations/cases for noncompliance with MPA and fisheries regulations.

This activity includes collaboration with the FSM Ridge to Reef (R2R) project, the SPREP Adaptation Fund project, the German Funded Nature Conservancy project, USAID Climate Ready and others contributing to capacity building efforts and capacitation of management authorities.

# Activity 2.1.2: Provide training on joint-enforcement techniques to further the establishment of joint enforcement taskforces with NGOs and communities.

As is noted above in Activity 2.1.1, protected areas can promote adaptation to climate change but effectiveness requires proper management and enforcement. While there are 100 enforcement officers in the FSM, there is a need for NGO and community engagement to ensure widespread understanding of the rules and regulations and more collaborative enforcement efforts. Through this activity, the state Coordinators, the Program Manager, MCT and the state governments will offer workshops in each state to engage at least 4 agencies /NGOs/communities in each of the FSM states to receive training on best practices for joint enforcement to support the work under Activity 2.1.3,

### Activity 2.1.3: Establish joint/collaborative enforcement taskforces across the FSM states

While enforcement officers have a lead role in ensuring compliance with PAN and fisheries rules and regulations, collaborative enforcement teams that include representatives from communities, non-governmental organizations, and other state agencies not normally involved in enforcement activities have proven an effective mechanism to expand compliance in the FSM. After Activity 2.1.2 is completed, the Program Manager, state Coordinators and MCT will engage the *Guide to Support Development of Collaborative Enforcement Plans* (see section 3.1) to ensure the successful establishment of joint enforcement taskforces across the FSM to further enhance collaboration between enforcement officers, communities and NGO's.

#### Component 3. Community-level adaptive capacity to climate change

Outcome 3: Strengthened awareness and ownership of adaptation and climate risk reduction processes at local level

When the communities most affected by climate change are involved in designing the tools to manage climate risk, the likelihood that adaptation steps will be successfully implemented is increased significantly. Component 3 will engage communities to take effective ownership, through project implementation of eco-based solutions to adapt or reduce climate risks in their communities. While some communities have been actively setting their own priorities, and selecting adaptation actions through management planning/LEAP processes, others have yet to go through the management planning process. Component 3 will also engage a collaborative process to identify priority climate change impact vulnerabilities and develop and implement specific ecosystembased actions to address these priority vulnerabilities and in turn, strengthen the marine ecosystems ability to adapt to climate change stressors.

## Output 3.1 Issue sub-awards through a small grants program to support community-led ecosystem-based adaptation actions.

## Activity 3.1.1: Issue MCT guidelines for the small grants scheme granting process

The 54 communities that have already completed their planning and established priority actions for community resilience through the LEAP/management planning process do not have adequate financial means to implement their plans (see Section 4.6, Part 1). The needs and actions identified through the LEAP processes (see also 4.6, Part 1) will serve as the basis for communities' requests for support through this project's small grants program. See appendices x for lists of actions identified through management planning/LEAP processes in Chuuk, Kosrae, Pohnpei and Chuuk that could be funded under this project.

MCT will administer this portion of the project through its established process for awarding and managing sub-grants (see Section 4.2). MCT's Call for Proposals process will illicit invitations from protected areas management entities, community-based organizations and local conservation and climate change NGOs. A panel that includes members of the MCT Board Technical Committee and Conservation Program staff, will review the proposals based on eligibility, thoroughness and potential for tangible results including the following:

- Concepts provide for direct and concrete ecosystems- based adaptation projects that address the adverse impacts of, and risks posed by climate change eligible under the Adaptation Fund,
- Concepts have been developed through a community-driven and community-based consultative process,

- Projects will have a direct and positive impact on the community in which they are implemented,
- Projects employ ecosystem-based adaptation actions,
- Project proponents must have a plan to participate in learning and knowledge development and dissemination processes according to the knowledge management plan,
- Projects will adhere to both the MCT Environmental and Social Safeguards and Gender Policies.

Proposals that will not be funded under this grant scheme include:

- Projects that do not include a concrete adaptation action,
- Projects that increase the environmental and/or social vulnerability of beneficiaries
- Projects that reduce the ability of beneficiaries to adapt to climate change
- Projects that marginalize minority or vulnerable groups,
- Projects that do not show a community/stakeholder-wide consultation process,
- Projects determined to be high risk (Category A under MCT E&S Policy)
- Projects that do not comply with MCT's E&S and Gender Policies

### **Output 3.2:** Manage the implementation of sub awards to support ecosystem based climate adaptation actions in at least 8 communities

# Activity 3.2.1: Issue grants to local non-governmental organizations/management entities in each of the four states of the FSM (at least 8 communities).

After the Request for Proposals cycle as outlined in Activity 3.1.1, MCT will award funds to at least 8 communities to undertake a combination of concrete ecosystem-based adaptation actions to reduce climate change vulnerability and develop effective local fisheries management plans and marine protected areas plans or implement protected areas. Projects will be monitored through MCT's suite of tools for reporting inclusive of financial and narrative reporting tools and a comprehensive project management system. MCT's sub grantees, using the tools outlined above, will build the adaptive capacity of these communities to cope with potential negative impacts from climate change to coastal and marine resources and associated livelihoods through organization, awareness, adaptation planning, and project implementation.

For those projects that will be implementing the management planning/LEAP process, MCT will work to build skills of community facilitators within local organizations (government agencies and local organization partners) in each of the four states, to:

1. Effectively communicate impacts to socio-ecological systems from climate change and other threats, and

2. Carry out participatory assessments to develop appropriate community actions that are ecologically sound and consider long term resilience

#### **Summary of Possible Actions from Management Plans (see Appendix 4)**

- -Development of Marine Protected Area management plans
- -Development of Municipal ordinances for MPA's
- -Development of zoning rules for coastal development projects
- -Monitoring training for MPA enforcement
- -Developing no-tolerance agreements in line with state laws to ban destructive fishing practices
- -Surveys to support the development of Locally Managed Areas (LMA) for marine resources
- -Data collection and analysis to support sustainable fisheries planning
- -Development of awareness campaigns and materials for MPA's
- -Training in standardized fisheries and socio-economic monitoring methodologies
- -Re-vegetation of upland forests, coastlines and mangrove areas to decrease coastal runoff of sedimentation

#### Component 4. Improve Knowledge Management of Protected Areas for Livelihoods and Conservation

Outcome 4: Improved Knowledge Management for Protected Areas and Ecosystem based adaptation Solutions

This Component will result in the development of a systematic and documented approach to raising awareness on climate change and ecosystem based adaptation actions through awareness materials and data management. The project funds will support the creation of an on-line repository of GIS spatial analysis data including MPAs, evaluation reports, press releases and monitoring reports and final workshop outcomes and awareness materials on ecosystem based adaptation actions and implementation are prepared and disseminated locally, regionally and internationally.

Output 4.1: An On-line repository of GIS spatial analysis data including MPAs, evaluation reports, press releases and monitoring reports and final workshop outcomes.

# Activity 4.1.1: Establish Knowledge Management Plans for each state and collect project lessons learned and successes throughout project timeframe

In collaboration with MCT, the Program Manager and the state government, the State PAN Coordinators will develop their work plans inclusive of Knowledge Management plans in line with the overall guidelines of the project. Inception meetings with MCT, the

Project Manager and the State Coordinators in each state will provide opportunity to share project outputs and activities and work on the KM plan. This will include plans to collect the following: management and LEAP documents, press releases, project reports, progress reports, monitoring reports, pre-project and post-project surveys, maps, GIS spatial data, MPA lists and all other documents developed through the project.

## Activity 4.1.2: Develop an on-line repository of resources to be accessible by stakeholders, community members and regional/international audiences

In collaboration with MCT, the Program Manager will organize the on-line repository of project documents that will be accessible at the MCT website (<a href="www.ourmicronesia.org">www.ourmicronesia.org</a>). The Program Manager will work with the State PAN Coordinators to ensure that the workplan (Activity 4.1.1) allows for the timely and complete delivery of all project documents.



Figure 9: The Micronesia Conservation Trust website (www.ourmicronesia.org)

## Activity 4.1.3: Hold one workshop to share best practices and develop project success products for dissemination

In collaboration with MCT and the state PAN Coordinators the Program Manager and other partners will organize a workshop to bring together project stakeholders at the end of year 3 of the project. The workshop will include time for all to share project best practices and develop project success stories for dissemination. Moreover, workshop objectives will also include: presentations of project outcomes, evaluations of project outcomes and status, documentation of benefits of the project including discussions on any that were not realized including risks and how they were mitigated, discussing

measures, discussions about project implementation and information on how to replicate the project in other jurisdictions/communities. Furthermore, data and best practices will be developed into products that will be peer-reviewed, scientifically edited and published in journals or online through existing government and regional publications. MCT will carry out a peer-reviewed process for these products to ensure that the information is of high quality. All available information will also be distributed by CD to ensure full access for those without internet accessibility.

# Output 4.2: Development of awareness materials on ecosystem based adaptation actions and implementation are prepared and disseminated locally, regionally and internationally

## Activity 4.2.1: Development and disbursement of awareness materials for use by communities and educators

In collaboration with MCT, the Program Manager will work to ensure that the project is visible and that the lessons learned are made available to all stakeholders, communities and audience locally, regionally and internationally. This will be done by ensuring that information that is captured under Output 4.1 is disseminated. In this activity, resources will be developed for use in communities during their management planning/LEAP processes to understand examples of successful eco-system based projects in the region. Based on the Micronesia Challenge flipchart used in communities to share about the effects of climate change<sup>68</sup> (see Figure x), the resources will be shared with communities and local conservation NGO's. Resources will be printed and disbursed for use in future engagement activities. A CD will also be developed with all project resources to allow organizations, communities and others to print and use at any time. MCT will use its established learning networks such as the Micronesians in Conservation (MIC) and the Micronesia Challenge Measures group.

<sup>&</sup>lt;sup>68</sup> See: Micronesia Challenge FlipChart: https://www.dropbox.com/sh/cdpupit4x04sjri/AABO7VmL81ShmOZIGDZlz00fa?dl=0




Figure 10: Cover of the Micronesia Challenge Flipchart

**B.** Describe how the project / programme provides economic, social, and environmental benefits, with particular reference to the most vulnerable communities, and vulnerable groups within communities, including gender considerations. Describe how the project / programme will avoid or mitigate negative impacts, in compliance with the Environmental and Social Policy of the Adaptation Fund.

This project will provide economic, social and environmental benefits through the delivery of its interconnected components. It will focus on providing benefits to vulnerable communities in the four states of FSM who depend largely on their natural resources for their livelihoods and who are already facing the negative impacts of climate change.

<u>Economic Benefits:</u> This project will generate economic benefits in several ways, many of which will especially benefit the most vulnerable groups in the FSM, particularly through the small grants facility. Most evident among the economic benefits of the project is the fact that the successful achievement of the outputs under the first two components will result in the availability of considerable funding resources to support the operational costs of the PANs in the FSM. These funds will circulate in local economies, providing employment, supporting commercial activities and artisanal and small-scale enterprises as well. PANs also result in increased income generated by fisheries exploitation as spill-over increases the number and size of fish available for harvest and sale.

The second component of the project will also provide direct salary support to five individuals. In small island communities based on extended family systems and mutual support and obligation, this represents a considerable benefit. The state governments

have also committed to using a portion of the endowment revenues they will become eligible to access as a result of this project to continuing support these salaries after the life of the project.

The small grants facility will also direct considerable resources to vulnerable communities in the form of funds to carry out activities as well as supporting sustainable livelihood options such as small-scale eco-tourism, aquaculture and mariculture ventures. The indicative list of projects to be supported by the small grants facility will include activities that will provide informal employment opportunities around habitat restoration, small scale construction and community meetings (facilitation, catering, etc.).

The success of resource management activities will also result in improved health outcomes, which will lead to reduced health care costs for communities. Another economic co-benefit of the proposed project is the reduction of expenditures by community members on imported food items as local ecosystems recover and provide increased ecosystem services. This reduces their dependence on the cash economy. At the same time, increased revenues from fisheries harvesting activities resulting from increased spill-over from healthy MPAs will improve buying power.

<u>Social Benefits</u>: The social benefits of the activities proposed range from positive impacts on public health and human capacity to the reinforcement of traditional cultural practices and the protection of important heritage sites. The social benefits conferred will significantly impact the most vulnerable populations in the FSM as project activities are aimed at farmers, fishers and others who are most dependent on ecosystems services for their subsistence and livelihoods.

Food consumption patterns are also sensitive to the impacts of climate change, driving a trend of moving to imported foods and there is also a trend of NCDs, especially on low-lying atolls, related to overeating and changing dietary patterns towards increased consumption of imported, low quality foods<sup>69</sup> The restoration of coconut plantations and relocation of taro patches, the establishment of aquaculture and mariculture enterprises and the rehabilitation of watersheds will result in nutritional and public health improvements, as will the increased availability of fresh, locally-sourced protein and other foodstuffs.

Improved ecosystem services resulting from the projects supported through the small grants facility and through the successful management of PANs will result in positive public health outcomes as food security and nutritional status improve. This project is designed to include the implementation of concrete interventions and activities involving communities. Successful interventions will result in increased resource availability, access to sources of protein and other nutrition, opportunities for income-generation and other tangible benefits for the islands' residents.

<sup>&</sup>lt;sup>69</sup> This section draws heavily on the Federated States of Micronesia. (2012). *Second National Communication to the United Nations Framework Convention on Climate Change*. Palikir, Pohnpei.

The employment of the LEAP process encourages social cohesion and builds the capacity of local communities, increasing understanding of climate change vectors and growing planning and organizational skills and knowledge. Because the local peer learning networks involved in the implementation of this project rely primarily on local experts and consultants, the project will enhance local human capacity at the expert level as well as at the community level. Training activities for enforcement officers and the development of monitoring protocols and programs will also enhance local technical capacity and human resources.

The LEAP process employed in the selection of project activities in the small grants facility intertwines scientifically supported interventions with traditional resource management practices. This encourages the perpetuation of traditional knowledge and pride in local cultures and tradition. The small grants facility will also support activities which will require communal efforts and work as well as local material inputs as well, increasing ownership and participation. Additionally, two UNESCO Biosphere Reserve sites have LEAPs completed and will be eligible for inclusion in projects under the small grants scheme, thus enhancing the management and conservation of these important natural heritage sites.

Environmental Benefits: The environmental benefits of this project include the maintenance of the resilience of marine ecosystems to the impacts of climate change, by reducing current and predicted pressures and stressors. This will ensure that the ecosystem services currently provided, such as protection from storm damage and erosion and the provision of food resources, are maintained in the face of a changing climate regime. The dependence on the part of the FSM's vulnerable populations on subsistence fishing and farming makes them extremely vulnerable to the effects of decreased accessibility to and the rapidly depleting nature of the fishery. The protected areas will help rebuild fish stocks which play a significant role in the marine inorganic carbon cycle. The coastal wetlands, mudflats and reefs to be protected by this project's activities also offer protection against sea level rise, which leads to increased momentum for ecosystem-based adaptation to safeguard people, infrastructure and property against the adverse climate change impacts. Protected areas can also reduce loss, damage and degradation, thus promoting intact habitats, which in turn provide coastal defence and promote recovery after extreme events. Successful protected areas also limit direct anthropogenic stressors, thus enabling species to recover abundance, biomass, diversity, age structure and reproductive output. Larger populations are more resilient to extinction because there is higher reproductive output and a greater buffer against decline.

Table 8: Social, Economic and Environmental Benefits of the Project

Type of Benefit	Baseline Scenario	Key Benefits
Economic	remain largely dependent on	Healthier stocks due to reduced fishing pressure may result in spill over of adult fish into adjacent

Subsistence livelihoods are prevalent throughout the country. Approximately one in five adults self-reported as being engaged in the informal subsistence sector<sup>70</sup>.

11 percent of the population suffers from food poverty, while 29.9 percent of the population suffer from basic needs poverty. Opportunities for income generation are limited, especially in the rural parts of the country.

Unemployment is a serious problem not only in the urbanized centers of FSM States but also in rural areas.

High costs of health care due to diabetes and nutrition-related NDCs.

Lowered incomes from fisheries caused by depletion of fisheries resources due to coral reef and coastal degradation.

Few communities have the financial means to take effective ownership, through project implementation, of their capacity to adapt to or reduce climate risks.

The FSM government is not currently eligible to receive

fishing grounds<sup>71</sup> therefore providing for increased income and food security among populations around the MPA.

Component 2 will also improve food security and marine ecosystem health by strengthening near-shore fisheries management. Improved food security will lead to improved health as dependence on imported food declines and thus reduced health care costs and reduced expenditures on expensive imports.

Access to appropriate and sufficient support to assess vulnerabilities to climate impacts and design ecosystem-based activities to address these threats for communities.

Through sustainable financing mechanisms and the establishment of consistent local funding streams, MCT and its partners will sustain resource management and climate adaptation initiatives.

Employment for PAN coordinators resulting in increased local economic activity and support to local families and communities.

Training and material support to state government bodies responsible for enforcement of near-shore fisheries policy and management.

<sup>&</sup>lt;sup>70</sup> Federated States of Micronesia (2014) *Fifth National Report to the Convention on Biological Diversity*. Palikir, Pohnpei.

<sup>&</sup>lt;sup>71</sup> Vandeperre, F., Higgins, R. M., Sánchez-Meca, J., Maynou, F., Goñi, R., Martín-Sosa, P., Pérez-Ruzafa A., Alfonso P., Bertocci I., Crec'hriou R., D'Anna G., Dimech M., Dorta C., Esparza O., Falcón J.M., Forcada A., Guala I., Le Direach L., Marcos C., Ojeda-Martínez C., Pipitone C., Schembri P.J., Stelzenmüller V., Stobart B., Santos R.S. (2011). Effects of no-take area size and age of marine protected areas on fisheries yields: a meta-analytical approach. Fish & Fisheries, 12(4), 412–426.

	funds from the revenues of the Micronesia Challenge Endowment Fund.	Economic opportunities from ecotourism, aquaculture and mariculture activities.
	State marine resource agencies and enforcement divisions lack sufficient human and technical capacity to enforce rules and regulations.	
	Formal employment opportunities in conservation and climate change adaptation activities are limited.	
	Household food access is vulnerable because incomes are low and there is increasing reliance on imported foods which means cheap poor foods will be purchased	
	Rice and other poor-nutrient poor, imported foods are becoming the main staple food for Micronesians.	
	Dependency on food imports is causing loss of agricultural/crop diversity and taste of local foods, resulting in high incidence of non-communicable diseases	
Social	The cultural value of traditional activities is often over-looked and is one of the most essential and important benefits of	Traditional conservation methods will be prioritized strengthening and legitimizing local cultural values.
	healthy and functional coral reefs to FSM communities.	Increased support of traditional leaders (empowerment) in conservation efforts.
	Communities have been setting their own priorities and selecting adaptation actions through management planning/LEAP processes.	Increased societal cohesion which in turn increases the health and well-being of community members.

Communal fishing, sharing of resources, and the physical demands of reef fishing and important gleaning are societies adjacent to coral reefs. and the value of these activities cannot be replaced by the provision of canned and imported foods alone<sup>72</sup> both in terms of nutrition and in terms of community pride and cohesion

Improved enforcement, compliance and maintenance of traditional ways of life and enhanced commitment within communities for biodiversity conservation.

As coastal communities depend heavily on their local fishery, the fishery then becomes the key to community sustainability.

Improved community ownership and community-driven nature of projects which reflect the Micronesian culture of sustainable resource use<sup>73</sup>.

Low local food production and consumption habits favor imported food items. As a result, cash income is a major factor in accessing food.

Management capacity built within the existing government system.

A high unemployment rate, compounded by large household sizes, is resulting in growing poverty and hardship in FSM.

Use of local capacity and expertise to facilitate training activities and peer-learning, rather than depending on outside experts and consultants, thus strengthening local capacity and minimizing costs

State marine resource agencies and enforcement divisions lack sufficient human and technical capacity to enforce rules and regulations.

#### Environmental

Overfishing represents a critical issue faced by communities in the FSM.

Maintenance of the resilience of marine ecosystems to the impacts of climate change.

Local commercial fishers who employ unsustainable methods garner larger catches and have a bigger impact on fisheries. Reduction of current and predicted pressures and stressors.

<sup>&</sup>lt;sup>72</sup> Richmond, Kostka, Idechong (2009). Reef Ecology and Conservation.

<sup>&</sup>lt;sup>73</sup> Federated States of Micronesia (2014) *Fifth National Report to the Convention on Biological Diversity*. Palikir, Pohnpei.

Large species that are most vulnerable to fishing have become rare on most FSM reefs and are rarely found in fisheries landings today.

Many medium-sized target fish found in commercial markets are now showing strong decline in mean body sizes.

Modern fish landings are becoming dominated by smaller-sized herbivores that can grow and reproduce quickly.

Maintain efficacy of ecosystem services currently provided, such as protection from storm damage and erosion and the provision of food resources.

The maintenance of the resilience of marine ecosystems to the impacts of climate change, by reducing current and predicted pressures and stressors. This will ensure that the ecosystem services currently provided, such as protection from storm damage and erosion and the provision of food resources, are maintained in the face of a changing climate regime.

Impacts of terrigenous sediment, nutrients and pollutants on marine ecosystems reduced

Table 9: Social, Economic and Environmental Benefits by Output

Output	Key Benefits (Direct)		
	Economic	Social	Environmental
Component 1: Protected area management including near-shore marine ecosystems  Outcome 1: Natural assets or ecosystems under protected area management are adequately protected/rehabilitated through effective legislative, institutional and financial arrangements and support.  Output 1.1: Enable the FSM to Set up and initial implementation of effective FSM revenues from the effective FSM sub-account of national protected the Micronesia effective and improve population			
areas network framework and country strategy	Challenge Endowment.	effective and sustainable approach for MPA management and enforcement  Government endorsed protected areas network policy framework	connectivity, promote genetic diversity.

Output 1.2: Set up and initial implementation of effective state protected areas networks	Provide income/employment for 4 state PAN coordinators	and country program strategy encourage communities through the support of government Build capacity within the existing government system.	Increase ecologically meaningful dispersal distances, improve population connectivity, promote genetic	
Output 1.3: Effective mechanisms in place for State- level protected area management entities to receive financial support through the national protected areas network.	Infusion of funds and resources to state protected areas networks.	Increased local human resource and technical capacity.	diversity. Increase ecologically meaningful dispersal distances, improve population connectivity, promote genetic diversity.	
ecosystems Outcome 2: Natura	Component 2. Protected area management including near-shore marine ecosystems  Outcome 2: Natural assets or ecosystems under protected area management are adequately protected/rehabilitated through effective state-level enforcement of MPA			
Output 2.1: Improved state- level enforcement of MPA and nearshore fisheries legislation regulations	Successful MPAs result in spill-over of marine life, making it available for harvest, sale and other economic benefits	Increased local human resource and technical capacity.	Increase ecologically meaningful dispersal distances, improve population connectivity, promote genetic diversity.	
Outcome 3. Strength reduction processes		ownership of adapta	change tion and climate risk	
Output 3.1: Through a small grants program, issue sub-awards made to support	Sustainable livelihoods opportunities for community members	Improved public health outcomes.  Increased community	Impacts of terrigenous sediment, nutrients and pollutants on	

community- led,		cohesion, pride in	marine ecosystems
ecosystem-based	Reduced health	local knowledge	reduced
actions.	care costs	and participation.	
	Reduced expenditures on imported food items	Increased community capacity around planning and awareness of climate change adaption issues and strategies.	Increase ecologically meaningful dispersal distances, improve population connectivity, promote genetic diversity.
Output 3.2 Manage the implementation of sub awards to support ecosystem based climate adaptation actions in at least 8 communities.	Financial support for executing agencies and for MCT, a locally based and managed organization.	Increased organizational capacity for executing agencies and for MCT.	Impacts of terrigenous sediment, nutrients and pollutants on marine ecosystems reduced  Increase ecologically meaningful dispersal distances, improve population connectivity, promote genetic diversity.
Component 4. Im	prove Knowledge	Management of Pr	•
Livelihoods and Co		<b>.</b>	
Outcome 4. Improve	ed Knowledge Manage	ement for Protected A	reas and Ecosystem
based adaptation So	lutions		-
Output 4.1:		Central and locally,	
An on-line		regionally and	
repository of GIS		globally accessible	
spatial analysis		space to access	
data including		information on eco-	
MPAs, evaluation		based adaptation	
reports, press		solutions and	
releases and monitoring reports		replicable successes.	
and final workshop		3UUUE33E3.	
outcomes			
Output 4.2:		Knowledge and	
Development of		information	
awareness		captured and	
materials on		shared for	

ecosystem based adaptation actions and implementation are prepared and disseminated locally, regionally and internationally	replication and upscaling to other communities and countries securing future support for adaptation.
	Access to information provides communities with opportunities to lead their own adaptation projects

Vulnerable Groups and Indigenous Peoples: This proposal focuses on the residents of the FSM who depend on the marine environment for their economic and social well-being. Moreover, as women carry more of the domestic responsibilities of the home, including responsibility for the health and well-being of their families, this renders them even more vulnerable to the effects of decreased subsistence proteins and higher dependence on a cash economy with which they have limited participation.

The communities most vulnerable to the health effects of climate change in FSM include: populations at risk of being (or that have already been) displaced, for example residents of low-lying atolls or those living close to coasts, rivers and hillsides; women; those at the extremes of age (children and the elderly); those with pre-existing health problems (comorbid conditions, the disabled); certain occupations (fishermen, farmers, outdoor workers); the poor and socially disadvantaged; and those that lack access to public information broadcasts and communications (e.g. radio) (FSM Department of Health and Social Affairs, 2011).

MCT will ensure that the Learning and Knowledge Management plans developed for this project will capture and address any gender issues that negatively affect climate adaptation efforts. Importantly, the project will use participatory monitoring approaches that capture the differences in opportunities, risks and benefits for women and men that result from the adaptation process. The monitoring will also aim to capture gender differences in changes in resilience over the life of the project, and how these relate to other social, ecological, political and economic drivers of vulnerability to climate change. As in past and current efforts, youth groups will be particularly targeted with an emphasis on fostering interests and opportunities for young girls to engage in adaptation outreach, planning and actions.

**C.** Describe or provide an analysis of the cost-effectiveness of the proposed project / programme.

The cost-effectiveness and sustainability of the proposed project involve two key elements: the costs and benefits of the actions funded and the costs and benefits of the re-granting/enhanced direct access delivery method. Given the remoteness of the islands, and the costs associated with purchasing and transporting hard materials and supplies to the thousands of vulnerable communities in the FSM, MCT and its technical and implementing partners have adopted ecosystem-based solutions to climate change adaptation as the preferred approach for community-based actions. We have developed and implemented several programs and projects to further this approach with demonstrable success. These programs and approaches require lower levels of technical and financial inputs and yield tangible improvements in both ecosystem and social resilience. The LEAP process and examples of past projects that have been supported by MCT and described in detail in the Component 3 portion of this concept describe ecosystem based actions that have been successful in Micronesia.

IUCN has issued publications analysing the effectiveness and cost benefits of ecosystem-based adaption, finding green solutions effective and often also resulting in complementary benefits, thus increasing the value and sustainability of the actions. The Nature Conservancy (TNC), IUCN and other technical partners have also conducted cost-benefit studies for adaptation strategies selected by target communities across Micronesia using the LEAP process, considering grey and green solutions.

The preliminary results of the Micronesia-specific cost-benefit analysis work show that adaptation strategies such as restoration conservation and protection of watersheds bear significant positive results. The work conducted also shows that, in addition to the primary adaptation objective, increased water security in a watershed restoration project, for example and conservation and protection efforts are most effective since they bear additional benefits that hard infrastructures cannot provide. Ecosystem-based approaches also result in complementary benefits. These benefits include regulation of reduced erosion, carbon sequestration, waste water treatment, coastal erosion, improved water-quality, protection against extreme events, and enhanced coral reef health, as well as supporting species and genetic diversity. Overall, for a smaller investment in finances (cost), and other resources, the return in benefit associated with the eco-based adaptation solutions is more important than hard, infrastructure or grev solutions, Indeed, the preliminary results show that in general for eco-based adaptation solutions, the benefits outweigh the costs. For instance, each dollar invested in preserving or restoring coastal and marine ecosystems at two FSM sites yield, on average, US\$ 2. Similarly, the benefits of restoring watersheds for enhancing water quality outweigh the costs (Benefit-Cost Ratio = 4.81\$), indicating that green infrastructures (e.g. green buffers, vegetated strips) can help reduce the costs of water treatments by preventing sediments and pollutants entering waterways. In general, eco-based adaptation solutions represent a better investment because of the reduced operation and maintenance costs

in the long-term and the added value of benefits such as pollination or regulation of local climate<sup>74</sup>.

Activities under Components 1 and 2 will build from existing government structures, thus employing a cost-effective and sustainable approach for MPA management and enforcement. For Component 1, this will be accomplished by both embedding personnel and engaging existing staff within the executing entity(ies), which are national and state government agencies, to coordinate and spearhead the work of starting up and implementing the FSM national protected areas network and its constituent state-level protected areas networks. During state wide consultations for this proposal, all 4 state governments confirmed that once the project is complete, these positions will have become permanent positions within these agencies funded by national budgets. Under Component 2, MCT will provide training and material support to existing state government bodies responsible for enforcement of near-shore fisheries policy and management. This is a cost-effective approach as it does not duplicate government efforts, but rather builds capacity within the existing government system. MCT and its Pacific Islands Managed and Protected Areas Community (PIMPAC) partners also rely on local capacity and expertise to facilitate training activities and peer-learning, rather than depending on outside experts and consultants, thus strengthening local capacity and minimizing costs.

As communities adjacent to and benefiting from the adaption work are best positioned to implement and sustain the work, MCT will deploy a portion of the AF funds via enhance direct access/re-granting (Component 3). For component 3, MCT considered the following: Micronesian communities and local grant recipients currently do not have the absorption capacity to design and implement sound projects of more than \$100,000. MCT's decade of grant-making experience shows that projects of \$35,000 to \$50,000 have the most impact and that communities can handle these amounts without causing dissent and social problems. Larger grants require technical and financial management capacity beyond what community members, especially the most vulnerable groups, can effectively provide. Additionally, larger grants often attract unhelpful members of society who look to find ways to personally gain from such programs/projects. The experiences of the Global Environment Facility-Small Grants Program and other donor entities in the FSM corroborate this assertion.

As the FSM contains 607 islands and stretches across almost 3 million square kilometres of the Pacific, the tools and processes we employ are those that can be scaled up and/or replicated across the country without major equipment or costs. Activities in smaller/right-sized projects also prove more amenable to adaptive management when necessary and can be more practically replicated in other communities across Micronesia. Smaller/right-sized projects also compel communities to practice innovation, to find ways to provide in-

<sup>&</sup>lt;sup>74</sup> Brander, L., Hagedorrn, L., & Franco, C., Cost-Benefit analysis for Malem (Kosrae, FSM) climate change adaptation strategies, Cost-Benefit analysis for Pakin, (Pohnpei, FSM) and Cost-Benefit analysis for Oneisomw, (Chuuk, FSM) climate change adaptation strategies, climate change adaptation strategies, from the "Building the resilience of communities and their ecosystems to the impacts of climate change in Melanesia and Micronesia" financed by the German Federal Ministry for the Environment, Nature Conservation, and Nuclear Safety (BMUB) International Climate Initiative (IKI)

kind contributions, and to leverage additional resources to the project activities. Conversely, providing larger and/or inappropriate grants to local communities would certainly lead to more dependency on project funds and could lead to the design and implementation of project activities which cannot be maintained and sustained by the participating communities beyond the project period.

Given the above, this project includes an enhanced direct access approach to a small grants program under Component 3. Through these targeted small grants, communities will have access to appropriate and sufficient support to assess their vulnerabilities to climate impacts and to design ecosystem-based activities to address these threats. This is a more efficient and appropriate approach to supporting community activities than the traditional government assistance model.

In addition, MCT and its partners continue to work to advance ongoing sustainable financing approaches related to the Micronesia Challenge and its associated efforts. Through sustainable financing mechanisms such as the FSM's Micronesia Challenge Endowment Fund and the establishment of reliable local funding streams, MCT and its partners will sustain resource management and climate adaptation initiatives (such as this proposed project) beyond their periods of performance. The Micronesia Challenge Business Plan (appendix 5) identifies multiple sources of funds, including government budgets, the FSM MC endowment, international donor grants as well as the establishment of a national protected areas fund from tourism and fisheries fees. The model features a diversity of funds supporting the protected areas system including all ecosystem based adaptation activities. Moreover, each of the states are creating state level endowments as part of their protected areas laws to also provide further resources. There are a number of different mechanisms working together to ultimately sustain the protected areas and all adaption activities associated with the protected areas and the fisheries management effort. See below FSM Endowment Model for more information about that aspect of the funds. Because the FSM's participation in the Micronesia Challenge Endowment funding program is contingent upon the FSM PAN and Country Program Strategy both being operational and meeting the Micronesia Challenge Steering Committee's standards, the activities in Components 1 and 2 of this project themselves will result in the availability of sustainable financing for this work beyond the life of the AF project. An effectively implemented PAN will result in sustainable financing. Finally, MCT's core business, per its mission statement is: "We build partnerships, raise and manage funds, influence policy, and provide conservation and financing expertise." MCT's new Strategic Action Plan also prioritizes Climate Resilience as one of its key Impact Areas. Thus, fundraising and providing technical support for climate change adaptation work and projects such as those proposed here represents an organizational priority and will represent a significant portion of MCT's non-AF, work and budgets for the foreseeable future ensuring the sustainability of project results

Figure 11: FSM Model<sup>75</sup>

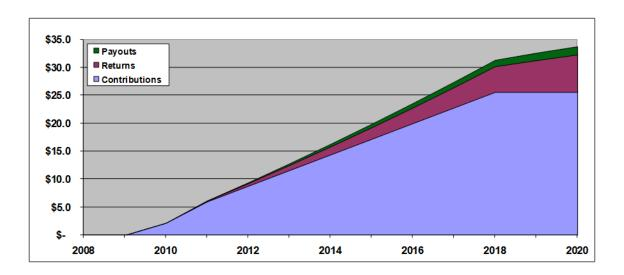


Figure 12: Endowment funds

<b>Endowment (\$M</b>	2008	2009	2010	2011	2012	2013	2014	2015	2016	2017	2018	2019	2020
Contributions	ı	ı	2.2	3.8	2.8	2.8	2.8	2.8	2.8	2.8	2.8	-	ı
Returns	-	-	-	0.2	0.5	0.7	1.0	1.3	1.5	1.8	2.1	2.4	2.5
Payouts	-	1	-	0.0	0.1	0.3	0.5	0.6	8.0	1.0	1.2	1.3	1.5
Total	-	-	2.2	6.1	9.3	12.5	15.9	19.3	22.8	26.5	30.2	31.3	32.3

D. Describe how the project / programme is consistent with national or sub-national sustainable development strategies, including, where appropriate, national or sub-national development plans, poverty reduction strategies, national communications, or national adaptation programs of action, or other relevant instruments, where they exist.

This project is consistent with the following FSM national government policies, laws, and international commitments:

- FSM's Nationwide Integrated Disaster Risk Management and Climate Change Policy
- Public Law No. 18-43 which corresponds to the FSM's Nationwide Integrated Disaster Risk Management and Climate Change Policy
- FSM's commitment to the United Nations Framework Convention on Climate Change
- FSM's commitment to the United Nations Convention on Biological Diversity

-

<sup>&</sup>lt;sup>75</sup>From "FUNDING THE MICRONESIA CHALLENGE: A REGIONAL PLAN FOR SUSTAINABLE FINANCE Part 2 of 3 of The Micronesia Challenge's Sustainable Finance Project". Carried out for the Micronesia Challenge Regional Coordination Office with the financial and technical assistance of Micronesia Conservation Trust and The Nature Conservancy. December 15, 2010 (Updated February 27, 2012)

- FSM National Biodiversity Strategy and Action Plan (NBSAP)
- The Micronesia Challenge
- Sustainable Development Goals
- The Pacific Framework for Regionalism
- The Paris Agreement
- Public Law CB18-134 to prohibit the targeting of sharks (Shark Law)
- Public Law 19-167 to extend the no commercial fishing zone from 12 to 24 miles

There are a number of sub-national development plans or relevant sectoral plans and strategies in the FSM. Those that do exist and which the proposed project is consistent with are:

- Chuuk State Biodiversity Strategy and Action Plan
- Kosrae Strategic Development Plan 2014-2023
- Kosrae Shoreline Management Plan
- Kosrae State Biodiversity Strategy and Action Plan
- Pohnpei State Strategic Development Plan -Planning for Pohnpei's Sustainable Future: 2023 and Beyond
- Pohnpei State Biodiversity Strategy and Action Plan
- Yap State Biodiversity Strategy and Action Plan

In 2013, the FSM government enacted Public Law No. 18-43 as well as approving the Federated States of Micronesia's Nationwide Integrated Disaster and Climate Change Policy (the "CC Policy"). The combination of the law and CC policy introduces certain legal obligations for departments and agencies of the National Government in relation to climate change. The act and the CC Policy provide the overarching framework for further detailed legislation on climate change, and is part of the FSM's commitment to the United Nations Framework Convention on Climate Change (UNFCCC).

This proposal aligns with the FSMs Intended Nationally Determined Contributions (INDC) under the UNFCCC to reduce greenhouse gas emissions. The FSM unconditionally committed to reduce by 2025, 28% its GHGs emissions below emissions in year 2000. Further and subject to the availability of additional financial, technical and capacity building support from the international community, the FSM could achieve by 2025 an additional reduction up to 35% below emissions in the 2000 base year. Three of the INDC necessary assumptions and conditions under their INDC commitment are addressed by this proposal through human, technical and institutional capacity development in:

- vulnerability assessment
- adaptation needs evaluation and prioritization
- climate finance access, mobilization and disbursement.

The proposed project directly addresses the Strategic Outcomes (2013-2023) identified by FSM's government in its CC Policy, specifically the following elements of the policy:

#### Economic resilience

- Robust agriculture, forestry and fisheries sectors that are able to rapidly recover from hazards and positively adapt to changing environmental circumstances
- · Reduced reliance on imported commodities

#### **Climate Change Adaptation:**

- Enable adjustments in natural and human systems in response to actual or expected changes in the climate or its impacts in order to moderate harm or exploit beneficial opportunities.
- . Adapt development and economic activities to gradual changes in average temperature, sea level, ocean acidification and precipitation.
- . Reduce and manage the risks associated with more frequent, severe and unpredictable extreme weather events.

The project further aims to expand and strengthen the implementation of FSM's protected area network by establishing state-level networks in areas of biological, cultural, and ecosystem significance in places where they currently do not exist, and strengthening the effective management of established protected areas. Building on existing government institutions at the different levels, the project will foster inter-ministerial and cross-sectoral coordination on climate change adaptation issues. These aspects of the project directly support the FSM's biodiversity goals as established in its National Biodiversity Strategic Action Plan, developed as part of the FSM's commitment to the United Nations Convention on Biological Diversity. Specifically, the project supports the following Themes:

**Theme 1: Ecosystem Management:** A full representation of FSM's marine, freshwater and terrestrial ecosystems are protected, conserved and sustainable managed, including selected areas designed for total protection. Objectives 1: (National and state protected area networks fully functioning), (Climate change vulnerability reduced in at least eight communities), Objective 2: (National and state protected area networks fully functioning), and Objective 3: (Climate change vulnerability reduced in at least eight communities), of this proposed program support this Theme.

**Theme 4: Agro biodiversity:** The conservation and sustainable use of Agro biodiversity contributes to the nation's development and the future food security of the FSM. Objective 3 of this proposed program supports this Theme.

**Theme 5: Ecologically Sustainable Industry Development:** Economic development activities in the FSM meet the needs of the population while sustaining the resources for the benefit of future generations. Objectives 2 and 3 of this proposed program support this Theme.

**Theme 9: Resource Owners:** Traditional resource owners and communities are fully involved in the protection, conservation, preservation, and sustainable use of the nation's biodiversity. All Objectives of this proposed program support this Theme.

As described above, the states have jurisdiction over the natural resources, thus each state in the FSM also developed State Biodiversity Strategic Action Plans. Component 1 activities are aligned with all five of these planning documents. In addition, each state has a fisheries plan, either as a standalone document or incorporated into broader economic/social development plans. More information about these sub-national plans will be provided in the full proposal.

**E.** Describe how the project / programme meets relevant national technical standards, where applicable, such as standards for environmental assessment, building codes, etc., and complies with the Environmental and Social Policy of the Adaptation Fund.

This project reflects identified national technical standards of the FSM. This project is directly aligned with the Climate Change Policy of the FSM 2009 that outlines best practices for technical and infrastructure solutions to climate change risks. Only ecosystem based projects will be supported by Component 3 adhering to the following guidelines from the CC Policy:

## Adaptation:

- a. All development activities in FSM to take into account projected climatic changes in the design and implementation as stipulated in the FSM Strategic Development Plan/Infrastructure Development Plan (SDP/IDP);
- b. To use eco-system based approaches where applicable
- c. To encourage and strengthen the application of traditional knowledge on conservation practices and other relevant areas.
- d. To develop and implement appropriate strategies to improve food production and other relevant sectors.

## Technology Transfer:

- a. To optimize the use of local technologies where available.
- b. To identify technology that is locally appropriate.
- c. To enhance easy access to, and sustainable use of new technologies

All potential projects will be screened for E&S risks following the MCT "Project Risk Assessment and Management Tool", and projects identified as Category A, "Projects with the potential to cause significant adverse social and/or environmental impacts that are diverse, irreversible or unprecedented", will not be pursued or funded by this program. The MCT E&S indicators directly reflect the FSM Environmental Impact Assessment Regulations developed to implement the Federated States of Micronesia Environmental Protection Act. In this way, this project will directly comply with the regulations and standards as stated by the FSM government EIA documents. While the National Infrastructure Development Plan FY2016 — FY2025 outlines strategies for their development, the FSM currently does not have official National Building Code Regulations. As none of the project activities will include major infrastructure development, the project will easily comply with any standards as they are developed.

MCT projects adhere to the objectives and requirements of its Environmental and Social Principles. In so doing, they will seek to i) strengthen the social and environmental outcomes of projects; ii) avoid adverse impacts where possible, and where unavoidable, apply the mitigation hierarchy of minimisation, mitigation and compensation / offset; and iii) strengthen MCT and its executing entities, grantees, sub-grantees and partners' capacity for managing social and environmental risks and impacts. MCT will only support projects that comply with national law and obligations under international law, and will apply the more stringent standard. MCT will work in a collaborative manner with regional, national, and local partners. MCT will ensure that grievance mechanisms are in place so that individuals and communities potentially affected by MCT supported programmes have access to effective mechanisms and procedures for raising concerns about the social and environmental performance of a project.

The activities of this proposal, particularly Component 1, will strengthen National and State standards for the development of protected areas networks. This project will continue to support these developments in conjunction with both National and State Governments, the State Environmental Protection Agencies, FSM Department of Resources and Development, State Departments of Marine Resources and the multitude of stakeholders involved in this work. The FSM states of Kosrae and Pohnpei have enacted legislation for the operation of state government-supported protected areas networks. Additionally, the states of Yap and Chuuk have developed protected areas network legislation/policy frameworks, currently under consideration in the state legislatures, to organize government-level assistance to municipal and community resource managers. Likewise, the national government is considering a draft national protected areas network framework and an associated country program strategy.

Further plans for adherence to National and State technical standards will be identified in the project monitoring and evaluation plan to be developed as part of the full proposal.

**F.** Describe if there is duplication of project / programme with other funding sources, if any.

While many of the activities outlined in this proposal align with and/or will build on past and ongoing efforts, MCT and its national executing agencies and local executing partners will ensure efforts are not duplicated with other funding sources. Moreover, MCT is both aware of and committed to discovering potential synergies that exist between projects that could be funded through the AF opportunity and those that are either already being implemented or on the horizon in the FSM. For example, projects (listed below) such as the Implementation of Micronesia Challenge and Climate Adaptation Plans for Forest Areas in FSM, Global Climate Change Alliance Adaptation Project and the focus of this AF proposal all feature the development of community-based management plans. As these projects will all be working towards similar outcomes, MCT is committed to maintaining transparent and open communication with project administrators in order to collectively glean best practices to benefit all project proponents to help decrease risk

and repetition during project implementation. MCT will also seek to work with other project administrators to determine possible gaps that could be filled by the AF funding. As well, MCT will work with project administrators to identify opportunities to share together at public events, conferences and meetings and support the outcomes of each other's projects.

Current initiatives in place in the FSM that are already supporting the management of protected areas include:

- "Supporting more effective natural resource management in Micronesia Project" with funding from the David and Lucile Packard Foundation, Margaret A Cargill Foundation. Past grants from these donors have allowed MCT to work in more than 30 sites and communities across the region. This funding is currently supporting the following local projects:
  - . Enhancing Montoring Surveillance and Control on Ant Biosphere Reserve in Pohnpei, FSM
  - . Mobililizing MPA Communities to Increase Adaptive Fisheries Management Capacity in Pohnpei, FSM
  - . Supporting Depehk Takaiou and Lenger MPAs as Model Sites in Pohnpei, FSM
  - . Expansion, Maintenance, Visualization of the Micronesia Challenge Coral Reef Monitoring Database
  - . Ensuring Effective Biodiversity and Ecosystem Management in Kosrae
  - . Update the Marine Protected Area Management Effectiveness (MPAME) Tool and provide training and funds for implementation in all 4 FSM states
  - . Development of a comprehensive fisheries management plan for the FSM
  - Support increased financial and human capacity academic scholarship funding.
  - Organizational capacity building for conservation organizations in the FSM.
- "Implementing Protected Area Networks and Improving Fisheries Management in Micronesia" funded by Oceans5 that is supporting the development and implementation of robust community outreach and media campaigns to garner widespread support.
- "Building the Resilience of Communities and their Ecosystems to the Impacts of Climate Change in Micronesia and Melanesia" funded by the German Government (BMU-ICI) through The Nature Conservancy (TNC) is supporting a number of adaptation projects across the region. In the communities of Tamil in Yap and Malem in Kosrae, funds will provide the foundations for the development of MPA's.

MCT has a positive record of coordination and collaboration and is consistently invited to inception and consultation meetings for projects being implemented in the FSM and the throughout the rest of the region. For instance, the Government of the FSM hired MCT as the local consultant for the development of their protected areas component under their

"Ridge to Reef Programme (R2R)" funded by the Global Environmental Facility (GEF5). The MCT Deputy Executive Director was invited to present about the work of MCT and progress made through its implementation of GEF4 project activities at the R2R FSM inception meeting. This enables MCT to be constantly informed of the work of other major projects and be aware of possible synergies to exploit and potential overlaps to avoid.

MCT program staff also participated in the ensuing, detailed discussions planning for GEF5 project activities and strategies for implementation. The partnerships formed by MCT and the R2R program administrators will ensure that our projects are aligned, that MCT will be involved directly with the work of the R2R in the communities and that we will maintain strong communication throughout implementation. MCT prioritizes its relationships with all organizations working towards the same goals in the FSM and will always work to find synergies to develop a truly symbiotic relationship.

As well, as the Secretariat of the Pacific Regional Environment Programme (SPREP) FSM Adaptation Fund Proposal: *Enhancing the climate change resilience of vulnerable island communities in Federated States of Micronesia* has recently been funded by the Adaptation Fund, MCT plans to work closely with the project team to the benefit of both projects. The National Coordinator for the project attended the Kosrae stakeholder consultation for this project. As one of the SPREP projects strategies is to provide communities with the resources and technical support needed to adopt and manage concrete climate change initiatives and actions, MCT recognizes numerous places of convergence and will seek to collaborate whenever possible. Moreover, as the SPREP proposal establishes the exact communities and sites that will be the focus of the project, MCT will ensure that funds under our AF project will not duplicate those of the SPREP project funding.

Below is a table highlighting current major initiatives underway in the FSM. These efforts are complementary to each other and MCT and its partners work regularly with the implementers in the table to ensure that efforts are not duplicated.

Table 10: Summary of current major initiatives underway in the FSM:

<b>Project Name</b>	Objective and Complementarity	Funding Source	Implement er(s)
Ridge to Reef Programme (R2R)	Improved resilience of PICT's, with a particular focus on communities through the integrated implementation of sustainable environmental management, climate change adaptation and/or mitigation and disaster risk. This proposal is not duplicative of this project. MCT was the local consultant on the development of the Protected Areas component of the overall R2R proposal and will continue to coordinate with the National Government on all aspects of implementation. MCT will work closely with implementing partners to	GEF	Governme nt of the FSM,

Building the Resilience of Communities	similar work in these locations again.  Eco-systems based climate change adaptation: community-level adaptation, national and subnational level capacity-building to guide, formation and	BMU-ICI/The Nature	MCT, TNC, partner NGOs,
Global Climate Change Alliance Adaptation Project	Build local/community capacity in FSM to be able to adapt to climate change; and to develop climate adaptation plans and implement plans in at least 3 communities (demo sites) in FSM. This proposal is not duplicative of this project. The sites for this project were/are Walung, Kosrae, Pakin, Pohnpei, and Piis Peniau in Chuuk. Under this project local NGOs used the LEAP tools described in the Concept to identify community climate change vulnerabilities and design management strategies to improve resiliency. The experiences of NGOs and communities are relevant to MCT's proposed project, particularly Component 3, but MCT will not fund similar work in these locations again	European Union/Univer sity of the South Pacific	MCT and partner NGOs in Yap, Pohnpei and Kosrae
Implementation of Micronesia Challenge and Climate Adaptation Plans for Forest Areas in FSM	Development and implementation of community-based management and adaptation plans. This proposal is not duplicative of this project. This project focuses on improving the management of specific parcels of forests in Kosrae, Pohnpei, Yap and Chuuk. Landowners are partnered with local NGOs to identify and implement targeted forest interventions, such as invasive species management. MCT will not fund similar work in these locations under its proposed project as the AF funds will focus on fisheries and PAN-related funding granting opportunities not forests.	United States Forest Service	MCT and partner NGOs in each of the 4 FSM states
Watershed Management Project	ensure that projects funded under the AF small grants scheme and the R2R are not duplicated in any way. In fact, MCT will work to ensure that all projects are complimentary and work together towards the shared project goals.  Improvement of water quality and reduction of sediment runoff through relocation of piggeries and conversion to dry litter system. This proposal is not duplicative of this project. The Watershed Management project is located in one community on Pohnpei in the FSM and will close by the end of 2016. Under this project farmers are receiving loans to convert piggeries and the community has agreed to limit upland farming in exchange for the construction of a community center. MCT will not fund similar work in this location under its proposed project.	Seacology, GEF Small Grants	MCT & Awak Youth Organizati on

1.0			
and their Ecosystems to the Impacts of Climate Change in Micronesia and Melanesia	evaluation of climate change policies and innovative financing mechanisms, such as through PES can support eco-systems based adaptation. This proposal is not duplicative of this project. The sites for this project are Onei, Chuuk; Pakin, Pohnpei; Malem, Kosrae, Tamil, Yap; Melekeok and Kayangel, Palau, and Wotho and Mejit in the Republic of the Marshall Islands. Under this project local NGOs used the LEAP tools described in the Concept to identify community climate change vulnerabilities and design management strategies to improve resiliency. The experiences of NGOs and communities are relevant to MCT's proposed project, particularly Component 3, but MCT will not fund similar work in these locations again. Funding under this project Tamil Yap and Malem, Kosrae will provide the foundations for the development of MPA's for these communities.	(TNC)	technical consultants
Increasing Coastal Resilience of Micronesia's Mangroves	1.Work with local governments, NGOs and communities to conduct a vulnerability assessment of Pohnpei's mangrove forests to identify threats, and create a mangrove adaptation plan with specific adaptation actions to address threats, 2. Assess the feasibility of funding habitat conservation by marketing carbon credits, 3. Share project results to catalyze similar projects throughout Micronesia. This project is focused on mangrove ecosystems on Pohnpei State, and in addition to the three broad goals above will also support a mangrove protected area in Sokehs, Pohnpei. MCT will not fund similar work under this Proposal.	US Department of the Interior, PICCC	US Geological Survey, US Fish and Wildlife Service, US Dpt of the Interior, TNC, Pohnpei State Gov, MCT, local NOGs, PICCC
FSM Joint National Action Policy and State Action Plans for Climate Change Adaptation and Disaster Risk Management	Assistance to FSM government with the development of this policy and plans. MCT's Concept does not include any activities that are duplicative of this planning project.	EU	SPC, EU, SPREP, FSM OEEM

Supporting more effective natural resource management in Micronesia Project	Build on the significant successes already achieved in support of the Micronesia Challenge, while advancing fisheries management, expanding necessary support for protected areas networks, and improving protected area effectiveness. Through this project the partners will also strengthen financial and human capacity in the Micronesian conservation community. Through this new project MCT is planning to issue approximately 15 competitively selected grants to partners in the FSM, Palau, and the Republic of the Marshall Islands that support one or more of the following:	The David and Lucile Packard Foundation, Margaret A Cargill Foundation	MCT and local partner NGOs
	<ul> <li>New protected areas are formally listed as part of jurisdiction PANs</li> <li>New protected area management plans are developed and/or revised</li> <li>Actions under management plans are implemented in protected areas</li> <li>Enforcement is measurably improved at protected area sites</li> <li>Community awareness and behavior change campaigns take place that result in increased support for and compliance with protected areas</li> <li>At least two people per jurisdiction trained in the use of the Marine Protected Area Management Effectiveness tool, and the tool is routinely used with protected area managers to gauge effectiveness of their efforts</li> <li>Science-to-management research projects conducted that directly influence protected area design and/or management plans</li> </ul>		
	It is likely that some of these awards will be to partners in the FSM that will support the country's PAN. However, this is not duplicative of MCT's Proposal, as Component 1 specifically focuses on strengthening the PANs at the National and State level by putting in place policies and frameworks. MCT's Proposal supports the PAN system, while this project will provide targeted support to individual protected areas/site specific projects.		
United States Peace Corps Small Project	Extend USAID's reach to remote communities by supporting, 1. Youth camps to promote awareness, knowledge & skills to become responsible natural resource stewards, 2. Trainings to support	USAID	United States Peace Corps

Assistance for Adaptation  Coastal Community	community adaptation to climate change and build capacity for disaster risk reduction, 3. Small-scale community projects that can demonstrate application of climate change & DRR principles. MCT will not fund similar activities in the same locations.  Build resiliency of vulnerable coastal communities to withstand more intense and frequent weather events	USAID	Developme nt
Adaptation Project	and ecosystem degradation and sea level rise by, 1. Rehabilitating or constructing new small-scale community infrastructure, 2. Building capacity for disaster prevention and preparedness, 3. Integrating climate resilient policies and practices into land use plans and building codes. MCT will not fund similar activities in the same locations.		Alternative s Inc., USP, Kramer Ausenco Papua New Guinea Limited, FSM OEEM
Pacific Catastrophe Management and Financing Initiative	Assistance with risk modelling and assessment tools to help better understand, model and assess exposure to natural disasters and engage in dialogue on integrated financial solutions for the reduction of Pacific island countries' financial vulnerability to natural disaster and climate change. MCT will not fund similar activities in the same locations.	WB and ADB	SPC, WB, ADB, Gov of Japan, Pacific Disaster Center

**G.** If applicable, describe the learning and knowledge management component to capture and disseminate lessons learned.

MCT recognizes the importance of knowledge management (KM) to enhance impacts, ensure sustainability, and facilitate scaling. Therefore, this project proposes a full component dedicated to 'knowledge management' (Component 4). This component is designed to provide a practical approach focused on documenting and disseminating project successes and lessons learned at the local, regional, and international level through differing mediums and methods. The responsibilities of the Project Manager, the State Coordinators and MCT will entail the implementation of specific activities and development of products as part of the knowledge management aspect. These activities will include the development of an on-line repository of GIS spatial analysis data including MPAs, evaluation reports, press releases and monitoring reports, a final project workshop for stakeholders to share best practices and project successes and a selection of resources for continued community management planning and implementation of ecosystem based adaptation actions. At project inception, and with the help of MCT, each State Coordinator will develop their own knowledge management plan within their workplans to ensure the successful capture and dissemination of lessons learned through the project. The plan will work in tandem with the monitoring and evaluation strategy of

the overall project and serve as the overall guide to facilitating, monitoring and evaluating all knowledge, communication and learning of the project.

The key areas of learning and knowledge sharing will be as follows:

- 1. A level of knowledge that will provide management entities enough awareness of the protected areas network policy and the associated country program strategy to enforce and implement in their communities.
- 2. A level of knowledge that will provide management entities the ability to apply and successfully access funding to support their protected area.
- 3. Guidance for communities on the process and criteria for accessing support from the grants program.
- 4. An understanding of existing and pending fisheries laws and regulations in the FSM (National & State).
- 5. Establishment of best practices and mechanisms for joint enforcement locally and nationally.
- 6. Improved community awareness in climate change and vulnerability & adaptation ecosystem-based management planning capacity.
- 7. An understanding of ecosystem-based adaptation solutions that local communities can implement on their own to increase their resilience to climate change impacts.
- 8. Models of successfully implemented management plans/ LEAPs.
- 9. MPA project monitoring & evaluation reports, press releases, lessons learned, and final workshop or project outcomes.

## The knowledge products will include:

- Adopted National Protected Areas Network Policy Framework and Country Program Strategies guiding the designation and operations of Protected Area Networks across FSM
- 2. Awareness Materials (visual, print, and virtual) on Protected Areas Legislation and Regulations in FSM.
- 3. Completed community management plans/ Climate Change Adaptation Local Early Action Plans (LEAPs)
- 4. National Protected Areas Network registry for all conservation area sites across FSM under PAN Network.
- 5. Local, national, and regional enforcement networks.
- 6. Joint Enforcement Agreements and collaborative networks.
- 7. Online repository of GIS spatial analysis data including MPAs, monitoring & evaluation reports, press releases, and final workshop outcomes
- 8. Documentation of lessons learned, case studies for communities

- 9. Awareness materials on Climate Change for communities and Facilitator's Guide for project/ site managers CDs, large Flipcharts, Posters.
- 10. Awareness materials on Climate vulnerability & adaptation and Facilitator's Guide for project/ site managers.
- 11. Scientific papers in refereed journals.

One of the key KM actions will be to embed a learning mechanism within the small grants component of the project. Executing partners in the field will be tasked with monitoring project progress and required to report on lessons and provide qualitative assessments on successes and challenges. As described in Part III D of the Proposal, MCT will use its existing suite of project management tools, the Grant Tools, to track individual subgrantee and project performance.

The trainings for management entities will entail an inception workshop to provide knowledge about the overall project, the protected areas network, state Laws and the small grants program as well as continued technical and capacity support for implementation of protected areas, adaptation actions, financial management and project management. The trainings for enforcement officers will entail consultation workshops facilitating process for delineating enforcement mandates and roles & responsibilities of conservation enforcement organizations and officers per the respective jurisdictions and organization. Key to effective enforcement of PAN laws and regulations, officers must be kept abreast of the policies and laws governing the PAN. Hence, enforcement officers will also undergo periodical training and evaluation on the awareness and knowledge on existing fisheries laws and regulations or resource management policy. Training for enforcement officers will also entail reviewing and understanding environmental laws and regulations both in English and the primary local vernacular to enhance capability in responding to and citing violations, and also carry out awareness-raising on laws.

The trainings for NGO and community members will entail community workshops focused on Protected Areas Networks, Ecosystem-based management, Climate Change Impacts, and Climate Vulnerability & Adaptation. Community workshops are to be supported with the use of appropriate tools and materials such as the MCT Climate Change V&A and Local Early Action Plan (LEAP) Toolkit and other related resources.

The work to establish the joint enforcement taskforces will entail consultation meetings among enforcement entities to delineate authorities, roles, and responsibilities, development of Memorandum of Understanding between collaborators, and development of Standard Operating Procedures. This initiative will also be supported through Micronesians in Island Conservation Network (MIC) and the Pacific Islands Managed & Protected Areas Community Network (PIMPAC) to further build the conservation enforcement capacity in FSM and across Micronesia.

MCT will share the results of this project through the online database and learning resources with a wide variety of audiences including: national and state-level government agencies, partner non-governmental organizations, and regional and international

conservation NGOs and multilateral institutions. At the regional and state levels, MCT will share project bright spots, lessons learned, and recommended approaches through the Micronesians in Island Conservation Network, the Pacific Islands Managed and Protected Areas Community, and the Micronesia Locally Managed Marine Areas Network. MCT, as a non-voting member of the Micronesia Challenge Steering Committee and frequent attendee/presenter at regional policy forums including the Micronesian Presidents' Summit, the Micronesia Chief Executives Summit, and MCT's sister organization the Association of Pacific Island Legislatures will use these platforms to share the results of the project and cultivate continued support of the Micronesia Challenge. MCT will also continue to share the progress of the Micronesia Challenge and will highlight specific results from this project through either its direct participation at, or through the Global Islands Partnership, at World Bank, United Nations Framework Convention on Climate Change, and the United Nations Convention on Biological Diversity events.

A community of practice will be convened of grant awardees to share experiences, brainstorm solutions to common challenges, and provide a network of support across islands. This community of practice will be integrated into the three peer learning networks that MCT already supports, the Pacific Islands Managed and Protected Areas Community, Micronesians in Island Conservation, and Locally Managed Marine Area Network, Micronesia Node, as well as the Global Islands Partnership. Below is a brief summary of each entity and its role in the proposed project. For more detailed information on each entity, see appendix 6.

Pacific Islands Managed and Protected Areas Community (PIMPAC): PIMPAC's mission is to provide continuous opportunities for the sharing of information, expertise, practice, and experience to develop and strengthen area-based management capacity throughout the Pacific Islands region. PIMPAC does this by providing support to area based management efforts in the region. This includes both land and marine managed and protected areas and aims to support a holistic approach to management from ridge to reef. As a social network, PIMPAC uses four main approaches to carry out its mission. They are: 1) Training and Technical Support, 2) Learning Exchanges, 3) Partnership Building, and 4) Communications/ Information Sharing. PIMPAC is currently co-coordinated by U.S. National Oceanic and Atmospheric Administration (NOAA) and MCT.

Micronesians in Island Conservation (MIC): MIC is a peer-learning network for conservation leaders of government agencies, NGOs, and local/regional initiatives, to leverage financial and human resources for greater conservation impact across Micronesia. Its purpose is increasing the success, effectiveness, and number of conservation leaders in the nonprofit and government sectors. MIC's approach is to create a support structure that fosters shared self-directed learning to address priority organizational and technical needs.

Locally Managed Marine Area Network, Micronesia Node (LMMA Network): The LMMA Network is a group of practitioners involved in various marine conservation projects around the globe who have joined together to increase the success of their efforts. The LMMA Network is a learning network, with participating projects using a common strategy

and working together to achieve goals. Members share knowledge, skills, resources and information in order to collectively learn how to improve marine management activities and increase conservation impact.

Global Island Partnership (GLISPA): GLISPA provides a global platform that enables islands to work together to develop solutions to common problems and to take high-level commitments and actions that address these global challenges.

**H.** Describe the consultative process, including the list of stakeholders consulted, undertaken during project preparation, with particular reference to vulnerable groups, including gender considerations, in compliance with the Environmental and Social Policy of the Adaptation Fund.

The stakeholders for this project include numerous local communities from across the FSM including local NGO's, Women's groups, Municipal, State and National Government entities, local communities, fishers and regional organizations. All these stakeholders have contributed to the development of this proposal and expressed strong support for the components of the project.

As this proposal was developed based on the ambitions of FSM stakeholders from its inception, MCT has continuously consulted to ensure that the proposal meets the needs of said agencies, NGO's, communities, women's groups and other organizations. Through MCT's ongoing engagement across the country, the Executive Director and other program staff have been engaging with identified stakeholders over many years, and therefore were already well aware of the climate adaptation and resources management needs of the communities around the FSM and this informed the development of the project concept paper which, in turn led to this proposal. Moreover, this consultation has included discussions with the highest-level officials in the municipal, states and national governments, including discussions with Governors, legislatures, Secretaries and Directors of relevant Departments.

MCT has over a decade of experience with the conservation of natural resources and climate change adaptation needs of the FSM. Consulting with communities and local conservation organizations regarding their needs and priorities has guided our work and programs since our inception. We strongly adhere to the principle that biodiversity conservation and climate change adaptation can successfully occur only when the people dependant on natural resources for their survival participate and are integrated into conservation and adaptation efforts<sup>76</sup>. In recent years, MCT has been the lead organization responsible for several direct consultations on various national and state projects.

One of MCT's most extensive previous stakeholder consultations involved the drafting of the FSM's 5th National Communication to the United Nations Convention on Biological Diversity. The primary method of data collection to inform the report was a series of two-

\_

<sup>&</sup>lt;sup>76</sup> Micronesia Conservation Trust Policy and Operations Manual

day stakeholder workshops held in each of the four states of FSM and at the national level, as well as individual meetings with key stakeholders. Over a three-month period at the end of 2014, the MCT report team met with over 100 individuals, including representatives from 60 national and state government resource management agencies, local NGOs, members of communities, traditional leaders, educational institutions, the private sector and regional and international donor and conservation organizations. During these workshops and meetings, stakeholders discussed the FSM's progress towards achieving objectives outlined in its national Biodiversity Strategic Action Plan. As a small island nation, conversations about biodiversity and protected area management also included significant discussions about the impacts of climate change and related community vulnerabilities. These discussions were captured in the 5th National Communication, which included sections on the accelerating impact of climate change on FSM ecosystems and communities. Because the stakeholders overlapped with those of this project and because of the results thereof, the 5th National Report is considered the initial unofficial consultations for this proposal.

Other recent opportunities for MCT to have consulted with local stakeholders include our work as the local protected areas expert for the development of the GEF5 Ridge to Reef (R2R) proposal that is directly related to this project and the consultations. MCT continues to provide this expert support during the current implementation of the R2R project through our close working relationship with its national and state coordinators. MCT was the executing organization for the UNEP GEF4 project "Micronesia Challenge: Sustainable Finance Systems for Protected Area Management in 'Micronesia Challenge' States". The project midterm and final evaluations provided MCT with input and direction that guides our continued work to support the region for protected areas management and climate adaptation work. The terminal evaluation of the project provided important stakeholder feedback from the external evaluator.

The stakeholders identified and consulted in the process of developing this specific, full proposal are as follows:

Table 11: Stakeholders (Consultations)

State/National/ Regional Partners	Communities	Government Agencies	NGOs
Chuuk State	<ul> <li>Toleisom         Community</li> <li>Oneisomw         Community</li> <li>Weno Community</li> <li>Faichuk         Community</li> </ul>	<ul> <li>Chuuk State Government</li> <li>Chuuk Governor's Office</li> <li>Office of Oversees Development Assistance</li> <li>Chuuk Department of Education</li> <li>Chuuk Office of Commerce and Industry</li> </ul>	<ul> <li>The Conservation Society of Chuuk (CCS)</li> <li>Chuuk Women's Council</li> <li>Micronesia Red Cross Society (Chuuk Chapter)</li> <li>UFO Women's Association</li> </ul>

		<ul> <li>Chuuk Environmental Protection Agency</li> <li>College of Micronesia Land Grant (Chuuk Campus)</li> <li>College of Micronesia Cooperative Research and Extension (Chuuk Campus)</li> <li>Historic Preservation Office</li> <li>Department of Agriculture and Forestry</li> <li>Department of Marine Resources</li> <li>Chuuk Ridge to Reef Project (R2R)</li> <li>Chuuk Budget Office</li> <li>Chuuk Attorney General's Office</li> </ul>	International     Organization for     Migration (IOM)     Faichuk Education     Program
Kosrae State	<ul> <li>Yela Environment Landowners Authority</li> <li>Malem community watershed core team</li> <li>Malem Municipal Government</li> <li>Lelu Town Government</li> </ul>	<ul> <li>Kosrae State Government</li> <li>Kosrae Island Resource Management Authority (KIRMA)</li> <li>Kosrae Project Management Office</li> <li>Department of Health Services</li> <li>Kosrae Conservation Enforcement Taskforce</li> <li>Kosrae State Land Court</li> <li>Kosrae State Legislature</li> <li>Division of Fisheries</li> <li>College of Micronesia - Cooperative Research and Extension (Kosrae Campus)</li> <li>Department of Resource and Economic Affairs (DREA)</li> <li>DREA Marine Fisheries</li> <li>DREA Division of Agriculture</li> <li>Kosrae State Land Court</li> <li>Kosrae Visitor's Bureau</li> </ul>	<ul> <li>Kosrae         Conservation and         Safety Organization         (KCSO)</li> <li>International         Organization for         Migration (IOM)</li> <li>Micronesia Red         Cross Society         (Kosrae Chapter)</li> <li>USAID Climate         Ready</li> <li>Kosrae Recycling         Program</li> <li>Kosrae Women's         Association</li> </ul>

Pohnpei State	<ul> <li>U Municipal Government</li> <li>Dehpahk/Takaiou Community</li> <li>Madolenihmw Municipal Government</li> <li>Division of Public Land Division of Agriculture</li> <li>Division of Fire and Emergency</li> <li>Department of Public Safety - Division of Forestry</li> <li>Pohnpei Environmental Protection Agency</li> <li>Pohnpei Ridge to Reef Project (R2R)</li> <li>Election Commission</li> <li>Department of Administrative Services</li> <li>Pohnpei Attorney General Office</li> </ul>
Yap State	<ul> <li>Weloy     Community</li> <li>Reey Community</li> <li>Tamil Community     Resource and     Conservation     Trust</li> <li>Ngulu Atoll</li> <li>Nimpal Challenge     Protected Area</li> <li>Yap State Government     Yap Governor's Office</li> <li>Yap Ridge to Reef     Project (R2R)</li> <li>Yap Environmental     Protection Agency     (EPA)</li> <li>Yap Fishing Authority</li> <li>Resources and     Development (R&amp;D)</li> <li>R&amp;D Division of     Agriculture and Forestry</li> <li>R&amp;D Division of Land     Resources     R&amp;D Marine     Ressources     Management Division</li> <li>Yap Community     Action Program     (YAPCap)</li> <li>The Nature     Conservancy     (TNC)</li> <li>Yap Institute of     Natural Science</li> <li>The Micronesia     Challenge (MC)</li> </ul>
National Government	Department of Resources and Development (R&D)     FSM Department of Foreign Affairs     FSM Office of Emergency and Environmental Management (OEEM)     FSM Department of Health and Social Affairs     Department of Transportation, Communication and Infrastructure     Office of the President     National Oceanic Resource Management Authority (NORMA)

	FSM Department of Education     FSM Philatelic Bureau     FSM Pacific Adaptation to Climate Change Project
Regional Partners	<ul> <li>FSM Pacific Adaptation to Climate Change Project</li> <li>The Nature Conservancy (TNC)</li> <li>Rare Micronesia</li> <li>Micronesians in Island Conservation (MIC)</li> <li>Pacific Islands Managed and Protected Areas Community (PIMPAC)</li> <li>Locally Managed Marine Areas Network</li> <li>Secretariat for the Pacific Regional Environmental Program (SPREP)</li> <li>Secretariat of the Pacific Community (SPC)</li> <li>UN Small Grants Program</li> <li>USAID Climate Ready Project</li> </ul>

In 2016 and 2017, twelve official consultations meetings took place. These consultations provided opportunities to work with stakeholders to confirm priorities for this proposal, receive comments and answer questions to determine the final proposal request to the Adaptation Fund. Details are given below.

#### Final 2017 Consultations:

Over a 2-week period at the end of May and the beginning of June of 2017, the MCT Executive Director, the MCT Conservation Program Manager, the FSM Ridge to Reef Project Manager, and the Director of External Affairs for the Nature Conservancy, Micronesia Program travelled to all 4 states to conduct stakeholder meetings regaring the development of this proposed project. The Governor of Pohnpei, the Honorable Marcelo Peterson, joined the consultation team during their visits to Chuuk and Yap where he led the team discussions with government officials and held individual meetings with his counterparts, the Governors of Chuuk and Yap, to discuss support for this proposal. See appendix 7 for consultation sign in sheets.

During each of the four state-wide stakeholder meetings, the following agenda was followed:

- Opening: The Honorable Governor (per state)
- Introductions: Participants
- Background (Micronesia Challenge presentation on the UNDEP GEF4 Accomplishments and what still needs to be completed as well as status on the FSM Protected Areas Network Policy Framework): MCT Executive Director, Mr. Willy Kostka
- Ridge to Reef Synergies with AF Proposal: FSM Ridge to Reef Program Manager, Ms. Rosalinda Yatilman
- Adaptation Fund Proposal: MCT Conservation Program Manager, Ms. Tamara Greenstone-Alefaio
- A/F: Discussions, questions, comments, suggestions review of project results framework
- Discussion of LEAP/Management Plans in Place for each state and funding needs
- Wrap up/Last comments

The results of the consultation contributed to the strategic results framework elements of all four Components of this project.

A summary of all 12 consultations with stakeholders is described below and further details of consultation meetings in appendix 8.

Table 12: Consultation Meeting Summary

Meeting	Date	Consulted	Key Findings
Consultative Meeting 1	August 15th - 19th, 2016	80 participants at the 5th FSM Environment and Disaster Risk Management Conference	<ul> <li>The stakeholders agreed that the MCT AF project will focus on community led ecosystem based adaptation work while the SPREP AF led project would focus more on government led infrastructure development projects.</li> <li>MCT AF will also focus on capacity building support directly to those who are especially effected and/or most vulnerable.</li> </ul>
Consultative Meeting 2: (National Government)	May 8 <sup>th</sup> , 2017	<ul> <li>Secretary Mr. Marion Henry, Department of Resources and Development</li> <li>Director Mr. Andrew Yatilman, Office of Environment and Emergency Management Secretary</li> <li>Mr. Jackson Soram Department of Foreign Affairs, Assistant Secretary for Asia, Pacific, Africa &amp; Multilateral Affairs,</li> <li>Ms. Stacey Yleizah, Secretary to Secretary Soram</li> <li>Rosalinda Yatilman, FSM Ridge to Reef Project Manager.</li> <li>Mr. Gillian Doone, Office of the President</li> </ul>	<ul> <li>Need to ensure full coordination of proposal development and implementation with government offices currently implementing conservation and climate change related projects was shared.</li> <li>To ensure this collaboration, a request to have the FSM Ridge to Reef Project Manager join the MCT team on their state consultations was granted</li> <li>State PAN Coordinator funding: consensus recommendation to have the coordinators work within the State governments but remain on MCT payroll during project implementation. Each state will be responsible for organizing sustainable funding source post-project implementation.</li> <li>Affirmed National Government Support of project/priorities</li> </ul>
Consultative Meeting 3: (National Government)	May 12 <sup>th</sup> , 2017	<ul> <li>Alissa Takesy, Assistant Secretary of Resources Management and Development</li> <li>Rosalinda Yatilman, FSM Ridge to Reef Ms.</li> </ul>	<ul> <li>State PAN Coordinator funding: Ms.         Takesy felt that the positions were important to ensuring that the PAN work is completed and suggested that this be discussed in each state to ensure commitment from state government offices.     </li> <li>Affirmed National Government Support of project/priorities</li> </ul>
Consultative Meeting 4: (Pohnpei State Government)	May 16 <sup>th</sup> , 2017	Honorable Reed Oliver, Pohnpei State Lieutenant Governor	<ul> <li>Sincere gratefulness for the project concept recognizing the need for a more institutionalized protected areas network for Pohnpei.</li> <li>Confirmed project is in line with state plans for conservation/climate change projects.</li> </ul>

			<ul> <li>Garnered full support to the project including any coordination support necessary for consultations and implementation.</li> </ul>
Consultative Meeting 5: (Pohnpei State Stakeholders)	May 17 <sup>th</sup> /18 <sup>th</sup> , 2017	26 stakeholder representatives (see appendix xx for full list)      (see appendix xx for full list)	<ul> <li>Clarification on protected areas network (PAN) sustainable funding mechanism the Micronesia Challenge and how to access the funds leading to confirmation of the importance of this proposal.</li> <li>Community confirmation of project priorities</li> <li>NGO confirmation of project priorities</li> <li>Pohnpei State Government confirmation of project priorities</li> <li>Clarification on small grants component of proposal: sites not confirmed at proposal stage, an RFP will be mechanism for applying for funding.</li> <li>Establishment of priority projects to be possibly funded under the small-grants portion of this project (indicative list of needs)</li> <li>Concerns that local marine protected areas (MPA) are being exploited by local fishers and enforcement is underfunded. Support for the proposal's enforcement component was expressed by all.</li> <li>Commitment from state marine resources to fund a PAN Coordinator from their budget once AF proposal is complete</li> </ul>
Consultative Meeting 6: (Chuuk State Government)	May 24 <sup>th</sup> , 2017	<ul> <li>Honorable Johnson Elimo, Chuuk State Governor and advisors</li> <li>Honorable Speaker Innocente Oneisom</li> <li>Sabino Asor, Chuuk State Attorney General</li> <li>Kelbie Kennedy, Chuuk State Assistant Attorney General</li> <li>Natural Resource Management Agency</li> </ul>	<ul> <li>Chuuk state government confirmation of project priorities</li> <li>Commitment to work with Legislature to have the Chuuk PAN Law passed in the current government session</li> <li>Commitment to implement the recently passed Chuuk State Coastal Fisheries Act of 2017 and its associated rules and regulations.</li> </ul>
Consultative Meeting 7: (Chuuk State Stakeholders)	May 25 <sup>th</sup> , 2017	32 stakeholder representatives in attendance (see appendix xx for full list)	<ul> <li>Community confirmation of project priorities</li> <li>NGO confirmation of project priorities</li> <li>Chuuk State Government confirmation of project priorities</li> <li>Stakeholders shared an important reminder that in Chuuk and Yap, the marine resources are owned by individual owners, not the communities, something that must be considered within the context of this proposal.</li> </ul>

			Capacity for enforcement of great concern in Chuuk among all
			<ul> <li>stakeholders</li> <li>Establishment of priority projects to be possibly funded under the small-grants portion of this project (indicative list of needs)</li> <li>Commitment from state marine resources to fund a PAN Coordinator from their budget once AF proposal is</li> </ul>
Consultative Meeting 8: (Yap State Government)	May 29 <sup>th</sup> , 2017	<ul> <li>Honorable Tony Ganngiyan, Yap State Governor</li> <li>Yap State Senators: Joe Tiucheimal, John Masiwema, Lazarus Ulith, Stan Kensof, Ted Rutun, John Mooteb, Jerry Fagolimul, and Nickolas Figir</li> </ul>	<ul> <li>complete</li> <li>Community confirmation of project priorities</li> <li>NGO confirmation of project priorities</li> <li>Yap state government confirmation of project priorities</li> <li>Commitment to work with Legislature to have the Yap PAN Law passed in the current government session</li> <li>Commitment to include plan for sustainable financing in the Yap PAN law: a tourism departure fee of \$50 per visitor (Roomers Green Fee).</li> </ul>
Consultative Meeting 9: (Yap State Stakeholders)	May 30 <sup>th</sup> , 2017	22 stakeholder representatives in attendance (see appendix xx for full list)	<ul> <li>Community confirmation of project priorities</li> <li>NGO confirmation of project priorities</li> <li>YapState Government confirmation of project priorities</li> <li>Reminder that the states while one national have different needs and priorities that need to be outlined in proposal.</li> <li>Establishment of priority projects to be possibly funded under the small-grants portion of this project (indicative list of needs)</li> <li>Commitment from state marine resources to fund a PAN Coordinator from their budget once AF proposal is complete</li> </ul>
Consultative Meeting 10: (Kosrae State Government)	June 4 <sup>th</sup> , 2017	Kosrae State Chief of Staff, Nena K. William     Simpson Abraham, FSM SPREP	Commitment on behalf of the Chief of Staff to continue to work with Governor and inform of project outcomes and inputs
Consultative Meeting 11: (Kosrae State Stakeholders)	June 5 <sup>th</sup> , 2017	29 stakeholder representatives in attendance (see appendix xx for full list)	<ul> <li>Community confirmation of project priorities</li> <li>NGO confirmation of project priorities</li> <li>Kosrae State Government confirmation of project priorities</li> <li>Establishment of priority projects to be possibly funded under the small-grants portion of this project (indicative list of needs)</li> </ul>

Consultative	June 5th 2017	Hagarahla Lisutanagt Courses Marius	Commitment from state marine resources to fund a PAN Coordinator from their budget once AF proposal is complete and Commitment from Governor representative that Kosrae Island Resource Management Authority (KIRMA) will house Coordinator
Consultative Meeting 12: (Kosrae State Government)	June 5 <sup>th</sup> , 2017	<ul> <li>Honorable Lieutenant Governor Marius Akapito Weno</li> <li>Kosrae State Legislature Senators including: <ul> <li>Joe Tiucheimal</li> <li>John Masiwemai</li> <li>Lazarus Ulith</li> <li>Stan Kensof</li> <li>Ted Rutun</li> <li>John Mooteb</li> <li>Jerry Fagolimul</li> <li>Nickolas Figir</li> </ul> </li> </ul>	<ul> <li>Commitment to establish sustainable financing for the PAN work including cost for the PAN coordinator from violation fees to support ongoing costs post- project implementation.</li> <li>Discussion around the Ridge to Reef project seed funding for \$10,000 to incentivize the state to legally establish a PAN fund.</li> <li>Discussion to use some of the Micronesia Challenge endowment fund after the end of the AF project to support some of the PAN costs, including the cost for the PAN coordinator.</li> </ul>

Finally, prior to this proposal submission, the Results Framework and the Budget were sent to all stakeholders for a final review and approval. Any suggested changes were made and the final RF and Budget are found within this proposal document.



Figure 13: MCT Adaptation Fund Stakeholder Consultation, Kosrae June 5th, 2017



Figure 14: MCT Adaptation Fund Stakeholder Consultation, Yap May 30th, 2017

# **Summary: Most Vulnerable Groups and Gender Issues:**

In the FSM, the indigenous people of the islands form the vast majority of the population and land and political institutions are in their full control. Still, there are vulnerable groups within the FSM who are sometimes left out of the consultative processes or lack opportunities to contribute their perspectives and needs to decisions that affect them. Those from distant outer islands, for instance, often live so far away from the political centres that transportation to and from their communities is infrequent, especially at certain times of year when the winds and tides make travel dangerous. As well, in the case of protected areas, there is the potential for some fishers to be marginalized and effected negatively through bans on certain types of fish or regulations that prevent them from fishing in their familiar fishing grounds.

During consultations for this proposal, MCT sought input from the most vulnerable: fishers, their families, women and coastal communities. Fishers in Pohnpei are concerned about resource decline and desire reforms that improve their livelihoods<sup>77</sup>. In Yap, fishers and communities are concerned about unsustainable fishing practices and the impact of changing weather patterns and warming ocean temperatures in the ocean<sup>78</sup>. In Chuuk, women fishers are concerned about the decrease in catch and the number of local fishers selling fish to outsiders/off island (through export)<sup>79</sup>. In Kosrae, community members have expressed concerns over a lack of enforcement for marine protected areas and sanctuaries<sup>80</sup>. Fishers perceive reef fish resources and reef quality to be in decline, with unsustainable fishing practices and environmental degradation the main factors mentioned. Almost all fishers overwhelmingly stated support for an institutionalized protected areas network along with proper enforcement in the FSM a well as a variety of

<sup>&</sup>lt;sup>77</sup> K. L. Rhodes, unpublished data 2013

<sup>&</sup>lt;sup>78</sup> MCT AF Yap consultation respondent, May 30th, 2017

<sup>&</sup>lt;sup>79</sup> MCT AF Focus Group, Chuuk Women's Group July 14th, 2017

<sup>80</sup> Utwe Municipal Government, Kosrae, 2011

state-imposed management options, such as size limits, species bans and limits on foreign fishing<sup>81</sup>.

In Pohnpei, Kosrae and Chuuk, women fish either alone or alongside their husbands or a male from the family. In Yap, while women do not go out fishing, they do collect marine resources/invertebrates through gleaning. In Kosrae, women practice mostly near-shore fishing methods as do Pohnpeian women who fish from the shore with a line and spool. The double impacts of decreasing fish supplies and their responsibilities of care of their family is of significant concern to women in the FSM<sup>82</sup>. During a focus group conversation in Chuuk in July 2017, when asked what the biggest issue is with any existing marine protected areas in their communities, all participants were quick to agree that enforcement of existing rules and regulations, or lack of information about them, was the biggest problem<sup>83</sup>.

During consultations, fishers and their families expressed concerns about the overwhelming costs to fish for subsistence. One respondent remarked "...while the cost for fuel is increasing, we have to go further, spend more money on fuel and catch fewer and smaller fish"<sup>84</sup>. In Chuuk, a house-wife demonstrated the difficulty in relying on fishing for income mentioning that no one in her family fishes anymore, they are taxi drivers and security guards, and they can only eat fish if they have money to buy it at the market or another family shares with them<sup>85</sup>. This is also reflected in a 2006 video survey of fishers in Pohnpei where a fisher from the community of U said, "The price of gasoline is rising while the price of fish remains the same. We spend \$20.00 on gasoline, then the left over is not enough for our family needs"<sup>86</sup>. Since this statement was made, prices of fuel have continued to increase while the costs of buying fish has not increased proportionately.

While communities offered anecdotal support of the decrease in available fish and a need for quick management solutions, some also shared positive statements about their perceptions of already established protected areas. In Chuuk, women remarked "The MPA in my community is doing well and teaching others about this practice" In Pohnpei, one traditional leader (who is also a fisher) has seen the impacts of MPA's in his community: "Now we have begun to experience the differences between the places we set aside for MPA's and the remaining areas outside the MPA's. In the MPA's, the marine resources are plentiful, while the reefs outside the MPA's have been depleted. However, if we want to have healthy marine resources like 20 to 30 years ago, we should have more MPA's and take good care of these protected areas in order to protect fish populations and support diverse marine life so the future generation will be able to benefit these natural resources such as Bumphead Parrotfish, Napoleon Wrasse... and aggregating fishes that are vanishing overtime" \*\*8\*.

<sup>&</sup>lt;sup>81</sup> Based on MCT AF Consultations in all 4 states, 2017

<sup>82</sup> Based on MCT AF Consultations in all 4 states, 2017

<sup>83</sup> MCT AF Focus Group, Chuuk Women's Group July 14th, 2017

<sup>84</sup> MCT AF Focus Group, Chuuk Women's Group July 14th, 2017

<sup>85</sup> MCT AF Focus Group, Chuuk Women's Group July 14th, 2017

<sup>&</sup>lt;sup>86</sup> Conservation Society of Pohnpei, Fish For Life Video

<sup>&</sup>lt;sup>87</sup> MCT AF Focus Group, Chuuk Women's Group July 14<sup>th</sup>, 2017

<sup>88</sup> Conservation Society of Pohnpei, anecdote - 2016



Figure 15: Chuuk Women's Council Focus Group July 21st, 2017

**I.** Provide justification for funding requested, focusing on the full cost of adaptation reasoning.

The AF funds will be used to enhance the baseline commitments of the FSM government, local NGO's and community efforts to increase resilience to climate related stressors in the islands. While a number of on-going projects and programmes to increase ecological and community resilience to climate change are making some impact in the FSM, MCT and its partners recognize a gap in both local capacity and funding that will decrease with an award of AF funds. This project addresses short and long-term threats to the FSM marine ecosystem and sustainable food sources and will work in tandem with already existing programmes working towards the same objective such as the Micronesia Challenge. The project will further increase the collaborative efforts between FSM policymakers, local communities and NGO's as well as the continued efforts by scientists and regional organizations to support the work done in the FSM. While vital to the resilience and adaptive capacity of the country, a number of adaptation measures that have yet to be fully funded under current programs will be made possible through the AF funds. Adaptation measures such as integrating alternative livelihoods components and tools into existing community planning processes; conservation and climate adaptation efforts and the development of an institutionalized system for providing technical and financial assistance to FSM protected areas and strengthening the enforcement of near-shore fisheries regulations will all be made possible by this proposal.

**J.** Describe how the sustainability of the project/programme outcomes has been taken into account when designing the project / programme.

MCT is only recommending community-level project sizes and activities which can be supported by MCT, the national executing entity(ies) and grants to recipients within the life of this project. MCT, the national executing entity(ies), and grants recipients also intend to make sure there are linkages between this project's activities with other projects/programs to ensure they can be sustained. For Component 3 activities, MCT, its national executing entity(ies) and the grant recipients will encourage and/or require that project proponents include sustainable financing and sustainable livelihoods as specific activities. Component 1 is designed to support the start-up and initial implementation of national and state protected areas networks, and the FSM's Micronesia Challenge Endowment Fund and other national/state government allocations will support the maintenance of these networks. Lastly, Component 2 largely calls for training and human capacity building activities which are designed to improve long-term enforcement of near-shore fisheries regulations.

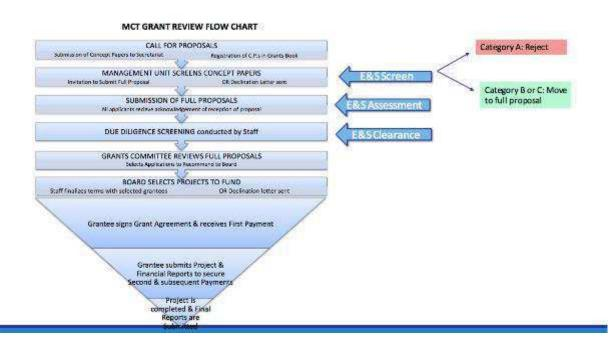
In addition, MCT and its partners are continuing to work to advance on-going sustainable financing efforts related to the Micronesia Challenge and its associated efforts. Through sustainable financing mechanisms such as the FSM's Micronesia Challenge Endowment Fund and the establishment of consistent local funding streams, MCT and its partners are working to maintain resource management and climate adaptation initiatives (such as this proposed concept) beyond the project/programme periods of performance. The FSM's participation in the Micronesia Challenge Endowment funding program is contingent upon the FSM PAN and Country Program Strategy both being operational and meeting the Micronesia Challenge Steering Committee's standards. Thus, the activities in all 4 of the Components of this project themselves will result in the availability of sustainable financing for this work beyond the life of the AF project. Effective institutionalization of the PANs supports and leads to the establishment of funding streams that guarantee continuity of funding and management. Moreover, during national consultations for this proposal, MCT received commitments from each state government entity to fund the state PAN Coordinator positions after this project is complete. As well, in July of 2017, the Board of the Green Climate Fund (GCF) approved the accreditation of Micronesia Conservation Trust. Accreditation from the GCF will provide another long-term source of funding beyond the life of this AF grant.

Finally, MCT's core business as stated in its mission statement is: "We build partnerships, raise and manage funds, influence policy, and provide conservation and financing expertise." MCT's new Strategic Action Plan also prioritizes Climate Resilience as one of its key Impact Areas. Thus, fundraising and providing technical support for climate change adaptation work and projects such as that proposed here is an organizational priority and will represent a significant portion of MCT's work and budgets for the foreseeable future.

**K.** Provide an overview of the environmental and social impacts and risks identified as being relevant to the project / programme.

The consultation process undertaken during the development of this project proposal (described in section H, Part 2) and MCT's over a decade of experience in implementing projects and activities such as those described in the indicative lists from management plans (see appendix 4) have not identified significant negative environmental or social risks relevant to the project herein proposed. Because the proposal includes several small grant projects which will only be finalized during the project development and appraisal processes of MCT's grant review process, the assessment of potential environmental and social risks will from part of the criteria used to asses detailed project proposals.

Figure 16: detail flow chart of MCT Grant Review Process89:



During this grant review process, MCT supported projects are screened for E&S risks using the procedures, documents, tools and templates that embedded in MCT's Policy and Operations Manual and MCT's Program and Project Planning Templates (see appendix 9) to executing partners. MCT has also developed a 'Project Risk Assessment and Management Tool' which has been expanded to include the identification, assessment, and management of E&S risks. Project E&S risks will be categorized as follows:

**Category A** – Projects with the potential to cause significant adverse social and/or environmental impacts that are diverse, irreversible or unprecedented.

-

<sup>&</sup>lt;sup>89</sup> Diagram developed for MCT by Nataij LLC 2016.

**Category B** – Projects with the potential to cause limited adverse social and/or environmental impacts that are few in number, generally site-specific, largely reversible, and readily addressed through mitigation measures.

**Category C** – Projects that include activities with minimal or no risks of adverse social and environmental consequences.

Category A projects will not be considered for MCT support. Requirements of assessment for Categories B and C are determined by national legislation and are contingent upon whether or not principles 5 through 11 of MCT's Environmental and Social Policy are triggered. Note that Category B and C follow the same decision pathway: If national legislation does not require an EIA/ESIA assessment and the safeguards are triggered, MCT or its partners must conduct a partial ESIA assessment. If the safeguards are not triggered, either a topic-specific assessment or risk assessment will apply. Particular attention will be given to ensuring that small grant projects do not impact adversely on any priority biodiversity areas or ecosystems, and that there are no negative impacts on local communities.

Project resources under the small grants facility will be allocated primarily according to the outcomes of the community-driven LEAP processes described in other sections and appendices of this project proposal. This process reinforces MCT's commitment to the full and fair inclusion of all members of participating and affected communities by ensuring that project activities come from the communities and local NGOs and that project management rests there as well. MCT-supported projects and activities will be gender-responsive in their design and implementation. The different needs, constraints, contributions and priorities of women, men, girls and boys will be identified and built into MCT's programming.

Finally, environmental and social risk screening and risk management planning are required elements of the Program and Project Planning Templates tool that will be provided to executing partners as part of the small grants facility of this project (see appendix x). The tool includes a risk screening process which results in a risk monitoring and management plan.

Table 13: Checklist of Environmental and Social Principles

Checklist of environmental and social principles	No further assessment required for compliance	Potential impacts and risks – further assessment and management required for compliance
Compliance with the Law	The project is in full compliance with FSM's national and state laws and policies. In particular, it takes into consideration the various resource tenure systems of	

	the four states of the FSM. MCT has more than 10	
	years of experience in implementing similar	
	programming and has not had any legal issues as a	
	result of the technical activities of its projects.	
Access and	Given the social makeup of the FSM and the	
Equity	immediate and significant role of communities in	
, ,	managing their natural resources, MCT plans to	
	engage and partner with local NGOs, government	
	structures, and communities. The project ensures that	
	women, men and youth have equitable access to	
	capacity building activities (training, meetings,	
	surveys, monitoring) and project benefits. Women	
	and youth have been and will continue to be engaged,	
	adhering to the MCT Gender Policy as well its	
	Environmental and Social Safeguards Policy.	
	Environmental and Social Risk screening and risk	
	management planning are required elements of the	
	grants management tool provided executing partners	
	as part of the small grants facility of this project. The	
	LEAP process on which the selection of projects to be	
	supported by the small grants facility is specifically	
	designed to make resource management planning	
	accessible and understandable to all members of	
	involved communities.	
Marginalized and	FSM does not have marginalized groups per formal	
Vulnerable		
	definitions. There are, however, vulnerable groups	
Groups	who are identified in the proposal as direct	
	beneficiaries of this project. These include women,	
	girls, children, men, the elderly, and people living with	
	disabilities, and communities living in remote areas	
	and atoll island environments.	
	The project-funded activities will prioritize the capacity	
	of these vulnerable groups to adapt to climate change,	
	and sea level rise, and to implement self-selected	
	priority actions (per the described LEAP process). The	
	access of vulnerable groups to information and their	
	ability to participate actively in consultations and all	
	activities of the project will continue to of paramount	
	importance.	
	Additionally, environmental and social risk screening	
	and risk management planning are required elements	
	of the grants management tool provided executing	
	partners as part of the small grants facility of this	
	project.	
	project.	

Human Rights	The project is in compliance with all applicable FSM and international laws relating to human rights. The proposed activities respect and where applicable, promote international human rights. MCT does not foresee any violation of human rights resulting from any of the projects components. The project funds will not support projects that could potentially exacerbate existing inequalities, particularly with reference to marginalized or vulnerable groups.	
Gender Equity	Because this project specifically targets community	
and Women's Empowerment	groups, ensuring gender equity and women's full participation and empowerment are critical to project success. The risk for not engaging is quite low but MCT will track and include specific plans on integrating gender. MCT has specific strategies in place ways for engaging women in the larger community and has experience implementing these strategies successfully. AF project funds will only support projects and activities which ensure that, during implementation, both men and women: i) are able to participate fully and equitably; ii) receive comparable social and economic benefits; and iii) do not suffer disproportionate adverse effects although no such effects are anticipated.	
	Environmental and Social Risk screening and risk management planning (including gender) are required elements of the grants management tool provided executing partners as part of the small grants facility of this project.	
Core Labour Rights	The AF funds will not support activities that would infringe on labour rights. The large proportion of project-funded activities will not involve formal labour arrangements. In the cases where the activities will involve employment (e.g. hiring of state PAN Coordinators), the Project is in compliance with all applicable FSM and international labor laws. All labour payments including ad hoc labour payments will adhere to State laws as promulgated by labour regulations defining the relevant wage rate, workers benefits and other relevant working conditions.	
Indigenous Peoples	As stated above, the indigenous people of the FSM are also the political, social, and cultural leaders of the country – the vast majority of the population is comprised of indigenous peoples. The vast majority of the participants in the consultations conducted during the development of this project proposal were	

	·	
	individuals indigenous to the islands where the project activities will take place. The few non-indigenous participants were long-term residents employed by organizations involved in climate change adaptation, conservation and related development and livelihoods projects and activities.	
Involuntary Resettlement	The AF funds will not support any activities that would result in involuntary resettlement. The activities of the proposed project, particularly those generated by the LEAP process, do not normally involve relocation of any type. The one example which does involve relocation, identified the need to move away from coastal inundation upland to former ancestral lands Many of the project activities are specifically designed to allow for local community members to remain on their family lands. Additionally, the sale of land is prohibited in the FSM and eminent domain has never been resorted to and strong local traditional leadership remains intact.	
Protection of Natural Habitats	Component 1 is focused on improving the effective management of protected areas in FSM; this is part of the Micronesia Challenge, which has been in place since 2006. The actions selected through the LEAP process to be supported by the small grants facility are also geared towards enhancing the resilience of ecosystems which provide community subsistence and livelihoods.	
Conservation of Biological Diversity	As described in response to question D above, the FSM's commitments to the UN CBD directly informed sections of the proposal; all four project Components provide positive support to the FSM's goals to conserve biodiversity.	
Climate Change	As a small island nation, the FSM faces considerable threats from climate change; this project is intended to help reduce vulnerability to these impacts and will not in any meaningful way increase GHG emissions. The majority of expected project activities under the small grants facility (as identified in LEAP documents) will involve small-scale local actions designed to increase ecosystem and social/economic resilience and do not involve activities which could result in any significant increase in greenhouse gas emissions or other drivers of climate change.	
Pollution Prevention and Resource Efficiency	The AF funds will not support any activities that could increase pollution, and all of the proposed objectives aim to improve ecosystem services (i.e. resource efficiency).	

Public Health	The AF funds will not support any activities that could negatively impact public health. Rather, several activities in the indicative lists of projects to be funded would have positive impacts on public health, particularly nutrition and water safety.	
Physical and Cultural Heritage	The AF funds will not support any activities that would infringe on physical and cultural heritage; to the contrary Objective 1 includes strengthening the management and preservation of such sites. Oftentimes traditional resource management practices adopted in the LEAP process reinforce cultural heritage practices. Moreover, the minimal threats to heritage posed by the monetization of cultural practices by ecotourism activities and attractions are acknowledged and will be mitigated.  The FSM has one World Heritage Site (the ruins at Nan Madol in Pohnpei State) and there are no projects identified in the indicative lists that would impact the area. The FSM has two UNESCO Biosphere Reserves	
	(Ant Atoll in Pohnpei State, and the Utwe-Walung Reserve in Kosrae State) and these two sites both have active management plans in place and have relevant projects in the indicative lists presented in this project proposal.	
Lands and Soil Conservation	The AF funds will not support any activities that would infringe on lands and soil conservation. As indicated in other sections of this table, the projects and activities proposed will have positive impacts on land and soil conservation.	

## PART III: IMPLEMENTATION ARRANGEMENTS

**A.** Describe the arrangements for project / programme implementation.

The project will be implemented through the four levels of governance of the FSM – National, State, municipal, and traditional. The management arrangements of the project have been designed to provide for coordination and close collaboration among project partners and key stakeholders, and wherever possible, alignment with other ongoing initiatives and programs of work. Regular feedback and communication on progress with project implementation will be maintained through the Project Manager, the State Coordinators, the Micronesia Conservation Trust through the project reporting structures, quarterly and annual reports, small-grants program reports, M&E and Knowledge Management plans. One of MCT's main objectives is to

draw lessons and experiences from the project implementation process to support overall climate change adaptation planning, decision making and monitoring and evaluation for the project with a view to enhancing the benefits of adaptation responses both nationally and internationally.

- The executing entities will be the FSM Office of Environment and Emergency Management, the FSM Department of Resources and Development, Pohnpei State Government, Kosrae State Government, Chuuk State Government and the Yap State Government.
- The implementing entity will be: The Micronesia Conservation Trust
- Within the implement entity, an individual will be hired/identified to manage the project as Project Manager.
- For Components 1 and 2 the Project Manager will oversee the work along with MCT, all executing entities and the National Protected Areas Network Coordinator.
- For Component 3, the Project Manager will oversee the work along with MCT (specifically the Conservation Program Manager and the Conservation Team) to oversee the grants program. MCT will administer and issue the grants directly to the sub-grantees and the Project Manager will work in conjunction with MCT staff to manage the awards. See below for MCT's management framework.
- For Component 4, the Project Manager will oversee the work along with MCT, all executing entities.

#### Oversight, Governance and Coordination:

Oversight of project activities will be the responsibility of MCT. This will include a focus on social and environmental risk management. MCT will work key partner institutions including the Executing Agencies as outlined above and the NGO partners and communities as part of the small grants scheme. As a matter of principle, the project will work with and strengthen existing coordination, decision support and learning structures where these exist.

The Executing Agencies and the State Coordinators will report any unintended social and environmental risks that are detected through the project monitoring, evaluation and reporting processes to MCT and together, the entities will develop a proposed risk management plan that shows how these risks will be mitigated.

Strategic and Operational oversight will be guaranteed by MCT. MCT is governed by its Board of Trustees (BOT). There are four standing committees of the Board of Trustees: Governance,

Partnerships and Development, Technical and Investment and Finance. While the BOT will oversee the project through all standing committees, two of the committees will have more input, they are:

- Governance Committee: Purpose is to ensure that the BOT fulfills its legal, ethical and functional responsibilities through adequate governance, policy development, recruitment, training programs, evaluation of board members and the Executive Directors performance. Trustees serving on this committee seek effective ways to monitor BOT activity and MCT policies to ensure alignment with MCT's strategy, mission and goals.
- Technical Committee: Purpose is to ensure that grantmaking procedures are carried out according to MC's strategy goals, theory of chance and performance standards. Trustees on this committee seek to monitor and improve MCT's grant making as well as the efficacy of MCT's grants programs.

Per MCT's Adaptation Fund accreditation condition, MCT confirms the expertise and ability of our resources to complete or oversee procurements over \$10,000. MCT has a strong history of managing and distributing sub-grants to partners that often exceed \$10,000. Grants from MCT have been between \$5,000 and \$100,000. Sub grantees use our suite of Program, Project and Financial reporting and planning tools (the Grants Tools as attached to this proposal) to implement, monitor and report on their grants. MCT's own financial office abides by FSM and International accounting standards with oversight from the Executive Director and the Board of Trustees and the Operations Manual has a detailed procurement policy. Since MCT was accredited by the Adaptation Fund, we have hired a CFO (who is also a CPA) and improved internal procurement and financial management systems.

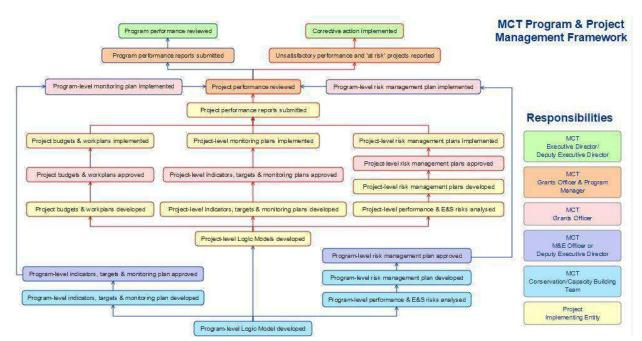


Figure 17: MCT Program and Project Management Framework:

## **Project Management**

The project will be administered by the Project Manager who will be housed at MCT and will report to the Deputy Executive Director and the Executive Director through the Conservation Program Manager. The State Coordinators will report to their State Government and the Program Manager. The Project Manager and the State Coordinators, in collaboration with MCT, will be responsible for providing technical leadership to the project, managing and coordinating project activities, reviewing quarterly reports, providing oversight on the day to day operations of the project including procurement, financial management and reporting, communications, monitoring and evaluation of project performance, and reporting.

## Management Responsibilities:

#### MCT Technical Committee:

Responsible for evaluation of open-call grant applications and selection recommendations

### MCT Executive:

- Overall responsibility for program governance
- Engage with external stakeholders and executing entities to address program problems and issues
- Responsible for conducting monitoring and evaluation of program performance

Program Manager, State Coordinators, MCT Conservation & Capacity Building Program Teams

- Responsible for the implementation of the program components and projects
- Engage with external stakeholders and implementing entities to achieve project objectives
- Responsible for conducting monitoring, evaluation and reporting of implementing entity project activities

## MCT Financial & Administrative Program Teams:

Responsible for oversight of financial records and reporting by implementing entities

#### **Executing Entities:**

- Responsibility for the implementing program's project components
- Engage with external stakeholders to achieve project objectives
- Responsible for conducting monitoring, evaluation and reporting of project activities and outcomes

**B.** Describe the measures for financial and project / programme risk management.

Table 14: Financial and Project Risks

Expected Risk	Rating of Risk	Risk Management Strategy
Limited political will or buy-in from national and state government stakeholders	Low	-Through state wide consultations, this project will begin with a high level of support from all levels of government -The inception workshop will invite high level stakeholders from national and state governments -Continued engagement and consultation with government officials will ensure they are aware of the project, progress and able to contribute to overall project direction and outcomes
Changes in Leadership to unsupportive leaders	Low	-In the case of leadership change, the project management will brief new leadership on the project -All relevant parties will be consistently informed of project progress and will be able to contribute to overall project direction and outcomes, this will include any new leadership
Short falls and interruptions in local funding streams	Medium	-The project outcomes will ensure that sustainable funding mechanisms, such as the Micronesia Challenge Endowment, are available to the FSM as security in the case of interruptions in other funding sources
Difficulties finding 4 strong applicants for the State Coordinators positions	Low	-The Inception workshop will include discussion on hiring State Coordinators and the State, National and community stakeholders will all be involved in ensuring that the positions are advertised far and wide -MCT envisions hiring successful college graduates who have the capacity and motivation for the positions. There are increasingly more college graduates returning home to FSM for employment.
Enforcement officers' engagement and participation in trainings is low	Low	-The inception workshop will clarify the project goals, strategies, objectives, activities, roles, responsibilities of all

		stakeholders and a project timeline will be shared -Planning for training will include enforcement officers to ensure that the timing, the outcomes and the locations of training/workshops make attendance possible for the officers
Small Grant recipients/PAN management entities are unable to manage the funds and projects under this grant scheme	Low	-Though MCT's capacity building program, all sub-grantees and management entities will be provided with technical support for fiscal management along with continuous support and monitoring
Potential for communities to lose confidence and momentum if there are delays/complications	Low	-The inception workshop will clarify the project goals, strategies, objectives, activities, roles, responsibilities of all stakeholders and a project timeline will be shared - Continued engagement with community stakeholders will ensure they are aware of the project, progress and able to contribute to overall project direction and outcomes including problem solving if there are delays or complications
Issues of capacity for implementing projects among community	Low	Though MCT's capacity building program as well as the State Coordinators and the Program Manager, all sub-grantees and management entities will be provided with technical support for project implementation along with continuous support and monitoring
Limited community will and engagement (men, women, traditional chiefs, local government representatives) for the work of implementation	Low	-The inception workshop will clarify the project goals, strategies, objectives, activities, roles, responsibilities of all stakeholders and a project timeline will be shared -Meetings will be called by the community leaders, State Coordinators and Project Managers to update progress and report on risks, issues and assistance that is required either by the communities or with them

Project implementation is stalled and/or suffers problems that prevent completion	Low	-The Monitoring and Evaluation plans include technical support and site visits to projects annually. This will ensure that all risks or problems are caught before they become obstacles to project completion
Established mechanisms (learning networks, print media, internet media) will be slow/do not prioritize project stories	Low	-The Knowledge Management plans of the Project Manager and the State Coordinators will ensure that media and knowledge dissemination are an integral part of their workplanBest practices, project successes and other communications will be shared widely through MCT's own mechanisms therefore ensuring that this information is prioritized
Locally available printing companies may not have all the necessary resources	Medium	-The project will seek printing companies from within the FSM -If local companies are not able to provide what is necessary, the project will seek services from neighbor countries such as Guam as it is close enough that transport of products will not be an issue
Those who need the information will not be able to access it due to difficulties with connectivity or access to internet access or other constraints	Low	-Resources will be made available on the internet but also on CD's and posters that will be distributed to communities, especially those without accessibility to the internet
Products will not reach communities	Low	-Through MCT, its project partner NGO's and the State Governments engagement with communities, there will be many mechanisms for ensuring that knowledge management products will be sent to even the most hard to reach communities

**C.** Describe the measures for environmental and social risk management, in line with the Environmental and Social Policy of the Adaptation Fund.

This project is categorized as a Category B project with low to moderate adverse Environmental or Social Impacts and therefore, no further measures for risk management are likely. Indeed, the project is anticipated to have numerous economic, social and environmental benefits (see Part 2, Section B for a summary of such benefits).

Table 15: Environment and Social Policy Principles addressed within this project:

ESP Principals	Addressed within the Project
Access and Equity	There is equitable access to the project benefits by all and it does not exacerbate any existing inequalities. The project does not impede access to any other basic rights or opportunities including infrastructure, sanitation, energy, land rights or other.  In Component 3, the LEAP process on which the selection
	of projects to be supported by the small grants facility is specifically designed to make resource management planning accessible and understandable to all members of involved communities.
Marginalized and Vulnerable Groups	FSM does not have marginalized groups per formal definitions and therefore this project does not include any marginalized groups. There are, however, vulnerable groups who are identified in the proposal as direct beneficiaries of this project. These include women, girls, children, men, the elderly, and people living with disabilities, and communities living in remote areas and atoll island environments.  This project does not negatively affect any of these
	vulnerable groups. In fact, the project is designed to focus on vulnerable groups and positively impact their lives.
Human Rights	This project does not foresee any violation of human rights resulting from any of its components.
Gender and Equity and Women's Empowerment	Women and men will have equal access to this project and its benefits including social, environmental and economic benefits. No gender will suffer negative effects from this project.
Core Labour Rights	All payments for labour under this project will adhere to State and National laws. The large proportion of project-funded activities will not involve formal labour arrangements and will be monitored through community and local partner engagement.
	The principal of equal wages for equal work between men and women will be strictly adhered to.
	The project will not promote employment of child labour in any of its sites.

	Forced labour or any form of bonded labour will be prohibited.
Involuntary Resettlement	This project will not involve relocation of any type.
Protection of Natural Habitats	Component 1 is focused on improving the effective management of protected areas. Component 3 is geared towards enhancing the resilience of ecosystems which provide community subsistence and livelihoods. All project components will not harm natural habitats.
Conservation of Biological Diversity	There is no risk to conservation or biological diversity from this project. All four Components provide positive support to the FSM's goals to conserve biodiversity.
Climate Change	This project will not result in any significant or unjustified increase in greenhouse gas emissions or other drivers of climate change.
Pollution Prevention and Resource Efficiency	This project will meet applicable international standards for maximizing energy efficiency and minimizing material resource use, the production of wastes, and the release of pollutants.
Public Health	This project will not negatively impact public health. In fact, an underlying outcome of Components 1-3 is to increase the food security of communities therefore positively impacting their health.
Physical and Cultural Heritage	This project will not infringe on any physical or cultural heritage. Component 3 in particular is designed to provide funding to communities to make decisions about their adaptation actions to ensure priority and protection of physical and cultural sites.
Lands and Soil Conservation	This project will not adversely impact land or soil conservation. The activities proposed in this project will have positive impacts on land and soil conservation.

# **D.** Describe the monitoring and evaluation arrangements and provide a budgeted M&E plan.

MCT uses a program logic-based approach to program and project planning, monitoring and evaluation. Program logic is a widely-used approach that involves analyzing a project and developing a visual logic model – a picture of the project. The model clearly shows the outcomes the project aims to achieve; the activities it will implement; and the cause-and-effect linkages between activities and outcomes. The theory and assumptions underlying the project are then examined. Finally, how success will be measure through indicators, targets, monitoring and evaluation is determined and documented.

This process is aided by MCT's Program and Project Planning Templates (see appendix x), which allow MCT and its implementing entity partners to cooperate on logic model

development and to identify and document assumptions; workplan activities; indicators, targets and monitoring; and evaluation questions, evidence requirements and evaluation methods. The Templates also facilitate the identification, analysis and mitigation planning for project performance and environmental and social risks.

Implementing entities report quarterly on their workplan and target performance, as set out in their logic model and project plan. MCT Grant Officers perform both remote and on-site monitoring and evaluation of implementing entity performance against both their project plans and against MCT-wide baseline performance measures and targets.

The following section outlines the principle components of the Monitoring and Evaluation scheme and indicative cost estimates related to M&E activities.

State Inception Workshops/Meetings: The Program Manager and the Executive Director of MCT will implement a national inception workshop for government as well as four state Inception Workshops. The inception workshops in each state will bring the project to the state stakeholders and the communities who will be involved. The workshops will also be important for understanding of the small grants program, encourage communities and management entities to apply for the small grants and carry out training to help the communities to submit proposals for the small grants scheme.

The overall objective of the inception workshops is for key stakeholders to take ownership of the project's goals and objectives and to work begin to work on the preparation of the state-level work plans for the project based on the project's strategic results framework (Table x). The key objectives and activities of the workshop are:

- To introduce the Program Manager to stakeholders and work out details for hiring the State Coordinators;
- To review and check the project results framework and add additional information if necessary;
- To review stakeholder understanding of the project components;
- To begin to draft the state level workplans;
- To clarify the monitoring protocol for indicators;
- To ensure that all stakeholders fully understand the project and are prepared for implementation
- To encourage communities and management entities to submit projects for the small grants program.

A Project Inception Report will be prepared immediately following the series of inception workshops. It will include an initial workplan divided in quarterly timeframes detailing the activities and progress indicators that will guide implementation during the project. The Report will also include appendixes of detailed project budget for the first full year of implementation, prepared on the basis of the AWP, and including any monitoring and evaluation requirements to effectively measure project performance during the first year of the project. Subsequent yearly budgets and update M&E requirements will be included in project progress reports.

Overall Project Annual Progress Reports: These reports will be prepared by the Project Manager in collaboration with the state Coordinators and MCT. The reports will be prepared with progress against set goals, objectives and targets, lessons learned, risk management and detailed financial disbursements.

Sub-Grantee Reports: As part of the MCT Program and Project Planning Templates, all sub-grantees receiving funding through Component 3 small-grants program will be responsible for reporting to MCT on project progress including monitoring and evaluation of the program. These reports will be sent to MCT on a quarterly basis and included in the overall Project Annual Progress Reports.

Terminal Evaluation: The project workplan includes a terminal evaluation that will be carried out within three months following implementation closure of the project. The evaluation will be carried out by an independent evaluator who will produce a terminal evaluative report.

The evaluation report will include progress towards the outcomes of the project and outline results against the strategic results framework. The evaluation will also provide a conclusion of the overall projects achievements of the goal, objectives, outcomes and outputs it set out to implement. The report will outline key management and capacity recommendations highlight results, lessons learned and best practices.

Table 16: Monitoring and Evaluation Plan and Budget:

Monitoring and Evauation Activity	Responsible Person	Year 1	Year 2	Year 3	Total \$	Timeframe
Inception Workshops	Project Manager/ED MCT	\$8,200			\$8,200	Within 1 month of project start
Inception Report	Project Manager				Part of Execution Costs	Within 3 months of inception workshops
Quarterly Progress Reports	Project Manager and State Coordinators				Part of Execution Costs	Quarterly
Annual Report	Project Manager and State Coordinators				Part of Execution Costs	Annually
Audits	External Audit	\$6,300	\$6,300	\$6,300	\$18,900	Annually

Yearly	Project	\$6,570	\$6,570	\$6,570	\$19,710	Annually
Monitoring	Manager					
Trip to each						
state						
Terminal	External			\$12,545	\$12,545	3 months
Evaluation	Consultant					after project
						closure
	Totals:	\$21,070	\$12,870	\$25,415	\$59,355	



Kosrae, MCT Photo

**E.** Include a results framework for the project proposal, including milestones, targets and indicators.

Table 17: MCT Project Results Framework (Next Page)

Outcome/Output	Baseline	Indicators	Target	Source of Verification	Risks and Assumptions
•			laiget	Source of Verification	Nisks and Assumptions
Component 1: Protected area Outcome 1: Natural assets or ecosystems under protected area management are adequately protected/rehabilitated through effective legislative, institutional and financial arrangements and support.	Natural assets or ecosystems under current protected area management arrangements are not adequately protected/rehabilitated through effective legislative, institutional and financial arrangements and support.  While protected areas can mitigate and promote adaptation to climate change, effectiveness requires proper management and enforcement.	Core Indicator 5.1: Natural Assets protected or rehabilitated – Area (Ha) of protected areas protected/rehabilitated through effective legislative, institutional and financial arrangements and support	At least 30% of the nearshore marine and/or terrestrial habitat in 8+ sites in the FSM, are protected or sustainably managed through improved fisheries management and locally managed marine areas that enhance biodiversity and fish biomass, improve livelihood and food security, and demonstrate scalable approaches for other sites in Micronesia/Pacific	Progress Reports/AF Terminal Report  Project Monitoring Reports  Project Evaluation Report  Scientific papers in refereed journals  Project Inception Report	Assumptions: Political will and commitment to endorse protected areas networks (National/State) Strong national and state leadership and support to engage in the project activities Support from Traditional Leadership Risks: Limited political will or buy-in from national and state government stakeholders Short falls and interruptions in least funding attaces.
Output 1.1: Set up and initial implementation of effective FSM national protected areas network framework	Draft national protected areas policy framework and an associated country program strategy under consideration by the FSM National Government (Department of R&D)  FSM government currently does not have an institutionalized system for providing technical and sustainable finance assistance to protected areas contributing to gaps in management.	No. of protected areas admitted to the national protected areas network	FSM Protected Areas Network Policy Framework endorsed and finalized  Associated FSM Country Program Strategy endorsed and finalized  National protected areas network operations manual developed  Test and implement the process by which management entities of state protected areas apply to join the national protected areas management network.	Endorsed and finalized Country Program Strategy document  Endorsed and finalized national protected areas policy framework document  National Protected areas network operations manual  All four states sites are registered to national protected areas network  Monitoring and evaluation framework document	in local funding streams  Assumptions: Political will and commitment to endorse protected areas network (National)  Strong national and state leadership and support to engage in the project activities  Risks: Limited political will or buy-in from national and state government stakeholders.  Changes in leadership to unsupportive leaders

Output 1.2: Set up and initial implementation of effective state protected areas networks	Kosrae and Pohnpei have PAN Laws in place for state protected areas  Yap and Chuuk have developed draft PAN laws, currently under consideration in the state legislatures.	No. of new state level protected areas  No. of protected areas that receive financial and technical support through the protected areas network  No. of State PAN laws passed  No. of Rules and Regulations established for PAN Laws.	At least 8 protected areas successfully join the national protected areas network  State Protected Areas Network Coordinators employed and placed in government offices in Yap, Chuuk, Kosrae and Pohnpei  Chuuk PAN Law passed, rules and regulations established creating state protected area networks  Yap PAN Law passed, rules and regulations established creating state protected area networks  All four FSM states have government-endorsed and fully functioning PAN laws and networks.  Established state protected areas networks	Progress Reports/AF Terminal Report  Project Monitoring Reports  Established knowledge management frameworks for the national protected areas strategy  Signed Employment Contracts for State Coordinators  Government legislative proceedings records  Yap and Chuuk states PAN Laws, rules and regulation documents  FSM receiving Micronesia Challenge Endowment funds, Funds transfers to protected areas  All four states are registered to national protected areas network  Progress Reports/AF Terminal Report	Assumptions: Political will and commitment to endorse protected areas networks (States)  Strong national and state leadership and support to engage in the project activities  There are 4 people with the capacity to lead the work as State Coordinators available and willing to apply  Risks: Limited political will or buy-in from national and state government stakeholders.  Difficulties finding 4 strong applicants for the State Coordinators positions
			areas networks  Process implemented for management entities of protected areas to apply for protected area status to the states and officially join the state protected areas networks	Monitoring Reports	·

Output 1.3: Effective mechanisms in place for State-level protected area management entities to receive financial support through the national protected areas network.	Currently, the states do not receive funding through the PAN network and are not yet able to access the MC endowment funds or other sustainable funding mechanisms. Financing for protected areas comes from small projects that do not provide enough guaranteed and/or ongoing and consistent support  Management entities are not fully aware of the details of the protected areas network policy or the associated country program strategy. They will be required to understand these documents (including the to be developed national operations manual) to join the network and access the funding	National Protected Areas Network Policy Framework adopted by National government  Associated Country Program Strategy adopted  No. of workshops for management entities on the FSM national protected areas network policy, country program strategy and the national operations manual  No. of protected areas that receive financial and technical support through the protected areas network	Process implemented for state-level protected areas to apply to join the national protected areas network  FSM Protected Areas Network Policy Framework and associated Country Program Strategy adopted  Sustainable and sufficient financing for participating protected areas beyond the project timeframe established  Testing of application for funding process established and formalized through the national protected areas network  At least 5 protected areas receive sustainable finance and technical support through the national protected areas network	Government legislative proceedings records  All four states sites are registered to national protected areas network  FSM receiving Micronesia Challenge Endowment funds.  Funds transfers to protected areas  Surveys and interviews from training/evaluation feedback	Assumptions: Political will and commitment to endorse protected areas networks (States) Strong national and state leadership and support to engage in the project activities  Management entities have the capacity to manage the funds they receive  Risks: Limited political will or buy-in from national and state government stakeholders. Short falls and interruptions in local funding streams  Management entities are unable to manage the funds and projects under this grant scheme
	funding				Potential for communities to lose confidence and momentum if there are delays/complications

Component 2. Capacity build	ling and enforcement of regul	ations for protected areas a	nd near-shore fisheries		
Outcome 2: Natural assets or ecosystems under protected area management are adequately protected/rehabilitated through effective state-level enforcement of MPA and nearshore fisheries legislation regulations	Natural assets or ecosystems under current management arrangements are not adequately protected/rehabilitated through effective enforcement of MPA and nearshore fisheries legislation regulations	Core Indicator 5.1: Natural Assets protected or rehabilitated – area (Ha) of state waters adequately protected through effective enforcement of MPA and nearshore fisheries legislation regulations	At least 30% of the nearshore marine and/or terrestrial habitat in 8+ sites in the FSM, are protected or sustainably managed through improved fisheries management and locally managed marine areas that enhance biodiversity and fish biomass, improve livelihood and food security, and demonstrate scalable approaches for other sites in Micronesia/Pacific	Progress Reports/AF Terminal Report Project Monitoring Reports Project Evaluation Report Scientific papers in refereed journals	Assumptions: Enforcement officers are receptive to further training and are engaged Enough enforcement officers are employed to cover the area requiring protection  Risks: Enforcement officers' engagement and participation in trainings is low  Not enough enforcement officers are employed
Output 2.1: Improved state-level enforcement of MPA and nearshore fisheries legislation regulations	State marine resource agencies and enforcement divisions lack sufficient human and technical capacity to enforce rules and regulations.  Overfishing represents a critical issue faced by communities in the FSM  Local commercial fishers who employ unsustainable methods (night-time spearfishing and net fishing) garner larger catches overall and have a bigger impact on the fisheries, and in turn negatively impact the livelihoods of the larger portion of the population that depends on fisheries as a subsistence protein source.	No. of trainings in Yap, Chuuk, Kosrae and Pohnpei on joint- enforcement techniques to further the establishment of joint enforcement taskforces in these states.  No. of participants and participant host organizations/cross sectors training represented at trainings  No. and location of trainings held on existing legislation and any newly adopted regulations and associated activities  Increase in enforcement officer knowledge and skills	At least 70% of all Enforcement Officers (100 total) in each of the FSM states receive training on existing and pending fisheries laws and regulations  Representatives from at least 4 agencies /NGOs/communities in each of the FSM states receive training on best practices for joint enforcement  Established joint/collaborative enforcement taskforces across the FSM states	Trainings documents including visuals and reports  Number of officially certified officers  Number of successful cases against violators  Progress Reports/AF Terminal Report  Monitoring Reports  Photos of trainings  Surveys and interviews from trainings (evaluation/feedback)  Citations for non-compliance	Assumptions: Enforcement officers are receptive to further training and are engaged  Enough enforcement officers are employed to cover the area requiring protection  Risks: Enforcement officers' engagement and participation in trainings is low  Not enough enforcement officers are employed

Component 3. Community-le	Protected areas can mitigate and promote adaptation to climate change but effectiveness requires proper management and enforcement	No. of citations for non-compliance with MPA and fisheries regulations.  Damaging marine food harvesting practices and levels reduced			
Outcome 3: Strengthened awareness and ownership of adaptation and climate risk reduction processes at local level	Communities have been actively setting their own priorities and selecting adaptation actions through management planning/LEAP processes  Few local communities have the financial means to take effective ownership, through project implementation their capacity to adapt or reduce climate risks  Many communities are unaware of the types of ecosystem based activities they can implement on their own to increase their resilience	Core Indicator 3.1. Targeted population aware of predicted adverse impacts of climate change, and have the means to implement appropriate responses	Communities with established priority actions implement concrete ecosystem-based adaptation actions to reduce climate change vulnerability  Communities without established priority actions have the means to develop effective local fisheries management plans and marine protected area plans  Impacts of terrigenous sediment, nutrients and pollutants on marine ecosystems reduced	Photos of projects Progress Reports/AF Terminal Report Monitoring Reports Completion Reports LEAP documents Management plans Completed Projects	Assumptions: Communities (men and women) are prepared to implement projects and have the capacity  Communities (men, women traditional chiefs, local government representatives) have the will and buy in to do the work to implement projects  Projects will be complete within the allocated timeline and have few problems  Risks: Issues of capacity for implementing projects among community  Limited community will and engagement (men, women, traditional chiefs, local government representatives) for the work of implementation  Project implementation is stalled and/or suffers problems that prevent completion

Component 4. Improve Knowl	edge Management of Protecte	d Areas for Livelihoods and	d Conservation		
Outcome 4:  Improved Knowledge Management for Protected Areas and Ecosystem based adaptation Solutions	No systematic and documented approach to raising awareness on climate change and ecosystem based adaptation actions through awareness materials or data management	Core Indicator 3.1. Targeted population aware of predicted adverse impacts of climate change, and have the means to implement appropriate responses	Online database compiled for project spatial analysis of MPA's, evaluation reports, press releases, monitoring reports and final workshop outcomes.	Knowledge Management Plan  Press Releases  Project Reports  Progress Reports/AF Terminal Report  Monitoring Reports  Workshop Report  Pre-Project and Post- Project surveys	Assumptions: Information will be shared through established mechanisms  Strong island and community interest in, support for, and engagement, in eco system based solutions.  Risks: Established mechanisms (learning networks, print media, internet media) will be slow/do not prioritize project stories
Output 4.1: An on-line repository of GIS spatial analysis data including MPAs, evaluation reports, press releases and monitoring reports and final workshop outcomes.	No repository exists focusing on GIS spatial data	No. of GIS MPA maps developed  No. of evaluation reports included  No. of press releases developed  No. of Monitoring Reports included  No. of stakeholders participating in community/government meetings to share about the project  No. of community members (men and women) participating in meetings to share about the project	At least 5 project success stories or knowledge projects have been produced, published and disseminated with stakeholders (in and outside of FSM) each project year  1 workshop to share project best practices and develop project success stories for dissemination	Repository/Files available for public/community retrieval on Micronesia Conservation Trust website Press Releases Project Reports Progress Reports/AF Terminal Report Monitoring Reports Workshop Report Pre-Project and Post-Project surveys	Assumptions: Local capacity exists to produce, publish and disseminate project outputs Information will be shared through established mechanisms The database will be easily accessible and information will be shared with those who need it  Risks: Established mechanisms (learning networks, print media, internet media) will be slow/do not prioritize project stories

		No. of workshops carried out to share best practices			Locally available printing companies may not have all the necessary resources  Those who need the information will not be able to access it due to difficulties with connectivity or access to internet access or other constraints
Output 4.2: Development of awareness materials on ecosystem based adaptation actions and implementation are prepared and disseminated locally, regionally and internationally	Resources available to communities to help them plan and implement ecosystem based adaptation strategies are not well publicized and internet connectivity issues in Micronesia makes them more difficult to access	No. of awareness materials available to the communities  No. of stakeholders participating in community/government meetings to share about the project  No. of community members (men and women) participating in meetings to share about the project  No. of project success stories developed and disseminated through developed projects	Awareness materials on CD's/large flipchart/posters for use by communities/facilitators including information on climate change and (ii) vulnerability and adaptive capacity (eco-based adaptation solutions)  Awareness materials on CD's/large flipchart/posters (500 total combined)	CD's Project Reports Progress Reports/AF Terminal Report Monitoring Reports Workshop Report	Assumptions: Local capacity exists to produce CD's and printed materials  Products will reach community members seeking to learn about the project and best practices  Risks: Locally available companies may not have all the necessary resources to produce CD's and printed materials  Products will not reach communities

F. Demonstrate how the project / programme aligns with the Results Framework of the Adaptation Fund

Table 18: Program Alignment with AF Results Framework

Project Objective/Component	Project Objective/Component Indicator	Fund Outcome	Fund Outcome Indicator	Grant Amount
Project Objective 1: Through effective legislative, institutional and financial arrangements and support, natural assets and ecosystems under protected area management are adequately protected/rehabilitated.	Hectares of natural assets under protected area management protected or rehabilitated through effective legislative, institutional and financial arrangements and support	Outcome 2: Strengthened institutional capacity to reduce risks associated with Climate induced economic losses  Outcome 5 Increased ecosystem resilience in response to climate change and variability induced stress  Outcome 7: Improved policies and regulations that promote and enforce resilience measures	2.1 No. of targeted institutions with increased capacity to minimize exposure to climate variability risks  5. Ecosystem services and natural assets maintained or improved under climate change and variability induced stress  5.1. No. and type of natural resource assets created, maintained or improved to withstand conditions resulting from climate variability and change (by type of assets)  7.1. Number of policies introduced to address climate change risks or adjusted to incorporate climate change risks	\$19,500
Project Objective 2: Through effective state-level enforcement of MPA and nearshore fisheries legislation and regulations, natural assets or ecosystems under protected	Hectares of natural assets under protected area management protected or rehabilitated through effective legislative, institutional and financial arrangements and support	Outcome 2: Strengthened institutional capacity to reduce risks associated with Climate induced economic losses	2.1 No. of targeted institutions with increased capacity to minimize exposure to climate variability risks	\$60,000

area management are adequately protected/rehabilitated.	Outcome 5 Increased ecosystem resilience in response to climate change and variability induced stress  Outcome 7: Improved policies and regulations that promote and enforce resilience measures	5. Ecosystem services and natural assets maintained or improved under climate change and variability induced stress  5.1. No. and type of natural resource assets created, maintained or improved to withstand conditions resulting from climate variability and change (by type of assets)  7.1. Number of policies introduced to address climate change risks or adjusted to incorporate climate change risks	
Project Objective 3: Enable strengthened awareness and ownership of adaptation and climate risk reduction processes at local level	Outcome 3: Strengthened awareness and ownership of adaptation and climate risk reduction processes at local level	3.1 No. and type of risk reduction actions or strategies introduced at local level	\$326,500
	Output 6: Targeted individual and community livelihood strategies strengthened in relation to climate change impacts, including variability	6.1 Percentage of households and communities having more secure (increased) access to livelihood assets	
Project Objective 4: Improve Knowledge Management for protected areas and ecosystem based adaptation solutions	Outcome 3: Strengthened awareness and ownership of adaptation and climate risk reduction processes at local level	3. Percentage of targeted population aware of predicted adverse impacts of climate change, and of appropriate responses  3.1 No. and type of risk	\$43,000
		reduction actions or strategies introduced at local level	



Nimpal Protected Area, Yap FSM (MCT photo)

**G.** Include a detailed budget with budget notes, a budget on the Implementing Entity management fee use, and an explanation and a breakdown of the execution costs (next page Table 19: Budget)

Project Components		Expected Outputs	Year 1 (US\$)	Year 2 (US\$)	Year 3 (US\$)	TOTAL (US\$)*
		Set up and initial implementation of effective FSM national protected areas ne				
1. Improve the implementation of protected	1.1.1	Registration cycle of initial 10 protected areas joining national network	1,000			\$1,000
areas and establish protected area near-shore marine ecosystem health; climate change	1.1.2					
resilience and food security	Output 1.2	Set up and initial implementation of effective state protected areas networks	•			
,	1.2.1	Chuuk and Yap PAN Law rules and regulations established	5,000		-	\$5,000
	1.2.2		,			\$0
	Output 1	L.3 Effective mechanisms in place for State-level protected area management of	entities to receive fina	ncial support through	h the national protect	ed area network.
	1.3.1	Workshops for participating state entities on the NPAPF/CPS/Operations	13,500			\$13,500
		Manual/Application process for small grants	·			
	1.3.2					\$0
		TOTAL COMPONENT#1	19,500	-	-	\$19,500
2. Strengthen the enforcement of Protected	Output 2.1	Improved state-level enforcement of MPA and nearshore fisheries legislation r	egulations			
Areas and near-shore fisheries regulations to	2.1.1	Organize and implement workshops for enforcement officers in each state	10,000	10,000	10,000	\$30,000
maintain near-shore marine ecosystem health;	2.1.2	Organize and implement workshops for NGO's/communities in each state	10,000	10,000		\$20,000
climate change resilience and food security	2.1.3	Establish joint/collaborative enforcement task forces across the FSM	5,000	5,000		\$10,000
	2.1.4					\$0
		TOTAL COMPONENT#2	25,000	25,000	10,000	\$60,000
3. Build community-level adaptive capacity to	Output 3.1	Through a small grants program, issue sub-awards made to support communit	y-led, ecosystem-base	ed actions.		
climate change	3.1.1	Implement the request for small-grants proposals and review process	1,500			\$1,500
	3.1.2		•			\$0
	3.1.3					\$0
	Output 3.2 Manage the implementation of sub awards to support ecosystem based climate adaptation actions in at least 8 communities  3.1.1 Grant awards issued to at least 8 communities for eco-based adaptation 250,000 75,000  3.1.2 3.1.3 Significant awards issued to at least 8 communities for eco-based adaptation 250,000 75,000  3.1.3 Significant awards issued to at least 8 communities for eco-based adaptation 250,000 75,000  3.1.3 Significant awards issued to at least 8 communities for eco-based adaptation 250,000 75,000	ities				
3.1.1 Grant award 3.1.2 3.1.3	Grant awards issued to at least 8 communities for eco-based adaptation	250,000	75,000		\$325,000	
			230,000 73,000	\$0		
	3.1.3					\$0
A la second Kennydodan Manananan of	0.1111	TOTAL COMPONENT#3	251,500	75,000	-	326,500
Increased Knowledge Management of     Protected Areas and Eco based Solutions for		An on-line repository of GIS spatial analysis data including MPAs, evaluation re	eports, press releases	and monitoring repor		
Livelihoods and Conservation	4.1.1	Final Project Workshop for all stakeholders to gather best practices, share			30,000	\$30,000
Elvelinoods and conscivation	4.1.2	maps, reports, management documents, for the repository				40
	4.1.2		-	-	-	\$0
	4.1.4					\$0
						\$0
		Awareness materials on ecosystem based adaptation actions and implemental	tion are prepared and	disseminated locally		
	4.1.1	Development and printing FlipChart/management planning resources with best practices to share with communities			10,000	\$10,000
	4.1.2	Production of CD with management planning resources with best practices to	_	_	3,000	\$3,000
		share with communities			3,000	75,000
	4.1.3					\$0
	4.1.4					\$0
		TOTAL COMPONENT#4	-	-	43,000	\$43,000
TOTAL COMPONENTS 1-4			296,000	100,000	53,000	449,000
5. Project Execution Costs	5.1	Salary of Project Staff	97,905	150,927	112,964	\$361,796
,	5.2	Financial Audit	5,694	5,694	5,694	\$17,082
		Operating Costs	14,050	5,550	6,300	\$25,900
	5.3	loberating costs			-,500	
	5.3 5.4	Travel Costs		-	5.545	313,935
			8,390 3,725	-	5,545 -	\$13,935 \$3,725
	5.4	Travel Costs	8,390		•	
	5.4 5.5	Travel Costs Training, Learning, Workshops	8,390 3,725	-	-	\$3,725
	5.4 5.5 5.6	Travel Costs Training, Learning, Workshops	8,390 3,725	-	-	\$3,725 \$26,710
6. TOTAL PROJECT COSTS	5.4 5.5 5.6	Travel Costs Training, Learning, Workshops M&E	8,390 3,725 6,570	- 6,570	13,570	\$3,725 \$26,710 \$0
	5.4 5.5 5.6 5.7	Travel Costs Training, Learning, Workshops M&E	8,390 3,725 6,570	- 6,570 168,741	13,570 144,073	\$3,725 \$26,710 \$0 \$449,148

Table 20: Salaries of Project Staff

Line Item	Year 1 Amount(\$)	Year 2 Amount(\$)	Year 3 Amount(\$)	Total Amount
Personnel				
Position				
Executive Director (YR1=10%, YRS2&£=15%))	\$7,170	\$11,185	\$11,632	\$29,987
Deputy Executive Director (5%)	\$2,979	\$3,098	\$3,222	\$9,298
Chief Finance Officer (5%)	\$3,090	\$3,214	\$3,342	\$9,646
Finance Officer (5%)	\$2,152	\$2,238	\$2,327	\$6,717
Administration Officer (5%)	\$1,067	\$1,110	\$1,154	\$3,331
Senior Grants Officer	\$0	\$0	\$0	\$0
Project Manager (100%)	\$29,786	\$30,977	\$32,216	\$92,979
Coordinators (4 at 100%)	\$36,000	\$74,880	\$38,938	\$149,818
Subtotal - Salaries	\$86,642	\$133,563	\$99,968	\$320,174
Benefits				
Social Security	\$6,498	\$10,017	\$7,498	\$24,013
401K	\$2,599	\$4,007	\$2,999	\$9,605
Medical	\$2,166	\$3,339	\$2,499	\$8,004
Total Benefits	\$11,263	\$17,363	\$12,996	\$41,623
TOTAL SALARIES AND WAGES	\$97,905	\$150,927	\$112,964	\$361,796

Table 21: Operating Costs

Line Item	Budget Detail	Base of Calculation	Year 1			Year 2			Year 3			Program Total
	Object Class Categories	Unit	Unit Cost	Qty	Total	Unit Cost	Qty	Total	Unit Cost	Qty	Total	
5.3- Operating												
1	Office Rent	Month	850	3	2,550	850	3	2,550	850	3	2,550	7,650
2	Office Supplies	Month	150	1	150	150	1	150	150	1	150	450
3	Office Equipment	lumpsum	1,200	5	6,000	1,200	0	0	1,200	0	0	6,000
4	Printing and Publication	Month	150	3	450	150	3	450	150	3	450	1,350
5	Audio/Visual	Pieces	500	5	2,500	500	0	0	500	0	0	2,500
6	Courier/Postage	Month	50	12	600	50	12	600	50	12	600	1,800
7	Comminications/Phones/ Internet	Month	150	12	1,800	150	12	1,800	150	12	1,800	5,400
8			0	0	0	0	0	0	0	0	0	0
	Total Operating Costs				14,050			5,550			5,550	25,150

Table 22: Travel Costs

Line Item	Budget Detail	Base of Calculation	Year 1			Year 2			Year 3			Program Total
	Object Class Categories	Unit	Unit Cost	Qty	Total	Unit Cost	Qty	Total	Unit Cost	Qty	Total	
5.4-Travel, Transportatio												
1	Inception Meetings in each state (Airfare)		2,000	2	4,000	2,000	0	0	2,000	0	0	4,000
2	Inception Meetings in each state (Accomodations)		75	28	2,100	75	0	0	75	0	0	2,100
3	Inception Meetings in each state (Car Rental)		50	14	700	50	0	0	50	0	0	700
4	Inception Meetings in each state (Per Diem)		50	28	1,400	50	0	0	50	0	0	1,400
5	Inception Meetings in each state (Airport fees all states)		95	2	190	95	0	0	95	0	0	190
6	External Consultant Final Eval (Airfare)		3,000	0	0	3,000	0	0	3,000	1	3,000	3,000
7	External Consultant Final Eval (Accomodations)		75		0	75	0	0	75	14		
8	External Consultant Final Eval (Car Rental)		50	0	0	50	0	0	50	14	700	
9	External Consultant Final Eval (Per Diem)		50	0	0	50	0	0	50	14	700	700
10	External Consultant Final Eval (Airport Fees)		95	0	0	95	0	0	95	1	95	95
	Total Travel & Transportation & Per Diem				8,390			0			5,545	13,935

Table 23: Training, Learning and Workshops

Line Item Budget Detail		Calculati				Year 2			Year 3			Program Total
	Object Class Categories	Unit	Unit Cost	Qty	Total	Unit Cost	Qty	Total	Unit Cost	Qty	Total	
5.5 Training, Learning,												
1	Inception Meetings in each state (printing/stationary)	lumpsum	1	500	500	1	0	0	1	0	(	500
2	Inception Meetings in each state (catering/venue)	Partipants	15	100	1,500	15	0	0	15	0	C	1,500
3	Technical Committee Meeting	lumpsum	1,725	1	1,725	1,725	0	0	1,725	0	C	1,72
	Total Training, Learning and Worksl	nops			3,725			0			O	3,725

Table 24: Monitoring and Evaluation

Line Item	Budget Detail	Calculatio	Year 1			Year 2			Year 3			Program Total
	Object Class Categories	Unit	Unit Cost	Qty	Total	Unit Cost	Qty	Total	Unit Cost	Qty	Total	
5.6-M&E												
1	Monitoring in each state (Airfare) Monitoring in each state	Trip	2,000	1	2,000	2,000	1	2,000	2,000.00	1	2,000	6,000
2	(Accomodations)	Daily	75	21	1,575	75	21	1,575	75	21	1,575	4,725
3	Monitoring in each state (Car Rental)	Daily	50	21	1,050	50	21	1,050	50	21	1,050	3,150
4	Monitoring in each state (Per Diem)	Daily	50	21	1,050	50	21	1,050	50	21	1,050	3,150
5	Monitoring in each state (Airport fees)	Daily	95	1	95	95	1	95	95	1	95	285
6	Monitoring in each state (Meetings) External Consultant Fee (Mid	Daily	100	8	800	100	8	800	100	8	800	2,400
7	Term/Final Evaluation)	Daily	500		0	500	0	0	500	14	7,000	7,000
8				8	0	0	8	0	0	8	C	0
	Total M&E			·	6,570			6,570			13,570	26,710

Table 25: Project Cycle Management Fee

Project Cycle Management Fee Amount	Year	#1	Yea	r#2	Yea	r#3	Tota	l Amount(\$)	Distribution
(a) Project Identification	\$	3,458.67	\$	-			\$	3,458.67	4.81%
(b) Preparation of Project Concept	\$	3,458.67	\$	-			\$	3,458.67	4.81%
(c) Preparation of the detailed Project Document	\$	6,917.35	\$	-			\$	6,917.35	9.63%
(d) Project Approval and Start Up	\$	1,729.34	\$	-			\$	1,729.34	2.41%
(e) Project Implementation and supervision	\$	13,834.70	\$	16,124.44	\$	11,036.10	\$	40,995.25	57.06%
(f) Evaluation	\$	5,188.01	\$	5,374.81	\$	4,729.76	\$	15,292.59	21.28%
TOTAL	\$	34,586.75	\$	21,499.26	\$	15,765.86	\$	71,851.87	100.00%

### **Budget Notes:**

#### Component 1:

- 1.1.1: Registration cycle of initial 8 protected areas joining national network: Funds for project Program Manager and MCT leadership to have meetings with FSM leadership to ensure collaboration on implementation of the initial cycle of protected areas to join the network.
- . 1.2.1: Chuuk and Yap PAN Law rules and regulations established: Funds required to ensure that the Chuuk and Yap PAN Laws and rules and regulations are in line with other state and national laws, are reviewed by the Attorney General and are prepared for submission to government.
- . 1.3.1: Workshops for participating state entities on the NPAPF/CPS/Operations Manual/Application process for small grants: Funds to hold workshops in each state to ensure that all eligible management entities and communities are aware of the details of the new policy and the process to join the national protected areas network and apply for funding under the small grants scheme.

## Component 2:

- . 2.1.1: Organize and implement workshops for enforcement officers in each state: Funds to train enforcement officers in each state on the new/existing policies, laws, rules and regulations so that they can better enforce and protect the protected areas in their care.
- . 2.1.2: Organize and implement workshops for NGO's/communities in each state: Funds to train local NGO's and community members on the new/existing policies, laws, rules and regulations so that they are aware and can work with the enforcement officers to ensure compliance with all policies/laws
- . 2.1.3: Establish joint/collaborative enforcement task forces across the FSM: Funds to develop task forces in each state made up of government, community, NGO and state enforcement officers to work collaboratively to ensure compliance with all policies/laws.

## Component 3:

- . 3.1.1: Implement the request for small-grants proposals and review process: Funds to ensure wide spread awareness of the small grants program including funds for meetings and advertising
- 3.2.1: Grant awards issued to at least 8 communities for eco-based adaptation projects: Funding to issue sub grants to local NGO's and communities to implement eco-based adaptation actions. Funds will average \$40,000 per project.

## Component 4:

- 4.1.1.: Final Project Workshop for all stakeholders to gather best practices, share maps, reports, management documents, for the repository: Funds to bring all stakeholders together (airfares, per diem, accommodations) to discuss best practices, project successes and develop products for further dissemination.
- . 4.2.1: Development and printing FlipChart/management planning resources with best practices to share with communities: Funding to develop resources to share with communities and resource managers to use as part of future engagement and resource planning.
- 4.3.1: Production of CD with management planning resources with best practices to share with communities: Funding to develop resources to share with communities and resource managers to use as part of future engagement and resource planning.

**H.** Include a disbursement schedule with time-bound milestones.

Table 26: Disbursement Schedule

DISBURSMENT SCHEDULE		One Year After Project Start	Year 2	Total
Scheduled Date				
Project Funds	\$432,334.37	\$268,740.71	\$197,073.29	\$898,148.36
Implementing Fee	\$34,586.52	\$21,499.26	\$15,765.86	\$71,851.64
TOTAL	\$466,920.89	\$290,239.96	\$212,839.15	\$970,000.00

Table 27: Project Disbursement Matrix:

No	Major Activity	Time Line
1	Inception Workshops (National, State and Community)	0-3 months
2	Project Manager Hired	0-3 months
3	State Coordinators Hired	3-4 months
4	Endorsement of Framework/Country Strategy	0-3 months
5	Yap and Chuuk PAN Laws	0-3 months
6	Workshops for Management entities/communities to understand policies, laws, mechanism for joing PAN network and small grants scheme	3-9 months
7	Workshops for enforcement officers, NGO's, communities on	4-36
	policies and laws	months
8	Establishment of join enforcement task forces	4-24
		months
9	Implementation of small grants program	9-36
		months
10	Collection of knowledge management, project successes, project	0-36
	products for further dissemination	months
11	Capacity building and training programs for sub grantees	0-36
		months
12	Program Management activities including reporting	0-39
		months
13	Terminal Evaluation	36-39
		months

# PART IV: ENDORSEMENT BY GOVERNMENT AND CERTIFICATION BY THE IMPLEMENTING ENTITY

A. Record of endorsement on behalf of the government<sup>90</sup> Provide the name and position of the government official and indicate date of endorsement. If this is a regional project/programme, list the endorsing officials all the participating countries. The endorsement letter(s) should be attached as an annex to the project/programme proposal. Please attach the endorsement letter(s) with this template; add as many participating governments if a regional project/programme:

Lorin S. Robert, Secretary, Federated States of Micronesia Department of Foreign Affairs

Date: 7, August, 2017

**B. Implementing Entity certification** Provide the name and signature of the Implementing Entity Coordinator and the date of signature. Provide also the project/programme contact person's name, telephone number and email address

I certify that this proposal has been prepared in accordance with guidelines provided by the Adaptation Fund Board, and prevailing National Development and Adaptation Plans including FSM's Nationwide Integrated Disaster Risk Management and Climate Change Policy and corresponding Public Law No. and subject to the approval by the Adaptation Fund Board, commit to implementing the project/programme in compliance with the Environmental and Social Policy of the Adaptation Fund and on the understanding that the Implementing Entity will be fully (legally and financially) responsible for the implementation of this project/programme.

Willy Kostka

Implementing Entity Coordinator

<sup>&</sup>lt;sup>6.</sup> Each Party shall designate and communicate to the secretariat the authority that will endorse on behalf of the national government the projects and programmes proposed by the implementing entities.

Date: 7, August 2017	Tel. and email: (691) 320-5670	
	director@ourmicronesia.org	
Project Contact Person: Willy Kostka		
Tel. And Email: (691) 320-5670 director@ourmicronesia.org		

#### **APPENDICES:**

Appendix 1: The Micronesia Challenge

Appendix 2: Further information re: LEAP

Appendix 3: Further information on Management Recommendations

Appendix 4: Summary of FSM Management/LEAP Plans (Per State)

Appendix 5: Micronesia Challenge Business Plan and Conservation Campaign

Appendix 6: Further Knowledge Management Details

Appendix 7: State Consultations Attendees List/Sign in Sheets

Appendix 8: Detailed Information: Consultation Meetings

Appendix 9: Program and Project Planning Templates

## **Bibliography of References**

Australian Bureau of Meteorology and Commonwealth Scientific and Industrial Research Organisation (CSIRO, Climate change in the Pacific: scientific assessment and new research. Volume 2. Country reports, 2011

Bernhardt JR, Leslie HM (2013) Resilience to climate change in coastal marine ecosystems. Annu Rev Mar Sci 5:371–392

Brander, L., Hagedorrn, L., & Franco, C., Cost-Benefit analysis for Malem (Kosrae, FSM) climate change adaptation strategies, Cost-Benefit analysis for Pakin, (Pohnpei, FSM) and Cost-Benefit analysis for Oneisomw, (Chuuk, FSM) climate change adaptation strategies, climate change adaptation strategies, from the "Building the resilience of communities and their ecosystems to the impacts of climate change in Melanesia and Micronesia" financed by the German Federal Ministry for the Environment, Nature Conservation, and Nuclear Safety (BMUB) International Climate Initiative (IKI)

Burke L, Reytar K, Spalding M and Perry A (2011) Reefs at Risk Revisited. World Resources Institute, Washington D.C.

Castilla J C, Campo MA, Bustamante RH (2007) Recovery of Durvillaea antarctica (Durvilleales) inside and outside Las Cruces Marine Reserve, Chile. Ecol Appl 17:1511–1522

Chollett I, Mumby PJ, Cort´es J (2010) Upwelling areas do not guarantee refuge for coral reefs in a warming ocean. Mar Ecol Prog Ser 416:47–56

Cuetos-Bueno and Hernandez-Ortiz 2015

Doney, S. et al (2012) Climate Change Impacts on Marine Ecosystems. Annual Review of Marine Science. (4) 11-37

Encyclopædia Britannica online, Encyclopædia Britannica, inc. (https://media1.britannica.com/eb-media/96/126096-004-C8AC5D46.jpg)

Enhancing the Climate Change Resilience of Vulnerable Island Communities in Federated States of Micronesia, Secretariat of the Pacific Regional Environmental Program (SPREP) Proposal to the Adaptation Fund, 2017

Federated States of Micronesia Infrastructure Development Plan FY2016-FY2025, Government of FSM

FSM Department of Finance and Administration (2016), Rapid Vulnerability Assessment Report: Federated States of Micronesia Readiness Phase. Pacific Community, Green Climate Fund.

FSM Second National Communication under the UN Framework Convention on Climate Change, 2015

FSM Macroeconomic Fiscal Forecasting Framework, December 2016 -Website: <a href="http://www.pitiviti.org/initiatives/economics/fsm.php">http://www.pitiviti.org/initiatives/economics/fsm.php</a>

Funding the Micronesia Challenge: A regional plan for sustainable finance Part 2 of 3, *The Micronesia Challenge's Sustainable Finance Project.* December 15, 2010 (Updated February 27, 2012)

Hsieh CH, et al. (2006) Fishing elevates variability in the abundance of exploited species. Nature 443:859–86

Hernandez-Ortiz et al. 'unpublished data', on commercial nearshore fisheries in FSM

Hoegh-Guldberg O, Bruno JF (2010) The impact of climate change on the world's marine ecosystems. Science 328:1523–1528

Houk, P. et al., 2012. Commercial coral-reef fisheries across Micronesia: A need for improving management. Coral Reefs, 31(1), pp.13–26.

Houk, P. et al., 2017. An applied framework to assess exploitation and guide management of coral-reef fisheries. Ecosphere, 8 (March)

Houk P, Camacho R, Johnson S, McLean M, Maxin S, Anson J, et al. (2015) The Micronesia Challenge: Assessing the Relative Contribution of Stressors on Coral Reefs to Facilitate Science-to-Management Feedback. PLoS ONE 10(6)

Houk, P. et al (2016). Status and management of coral reefs and fisheries resources in Chuuk Lagoon and Kuop Atoll, Federated States of Micronesia. Technical report for the Nature Conservancy and the US Department of Interior

Houk, P, Golbuu, Y. et al. Watershed discharge patterns, secondary consumer abundances, and seagrass habitat condition in Yap, Micronesia, Marine pollution bulletin, 2013

Intergovernmental Panel on Climate Change (2013) Climate change 2013: The physical science basis. Contribution of Working Group I to the Fifth Assessment Report of the

Intergovernmental Panel on Climate Change, eds Stocker TF, et al. (Cambridge Univ Press, Cambridge, UK).

Keener, V. W., Marra, J. J., Finucane, M. L., Spooner, D., & Smith, M. H. (Eds.). (2012). Climate Change and Pacific Islands: Indicators and Impacts. Report for the 2012 Pacific Islands Regional Climate Assessment. Washington, DC: Island Press

Lubchenco J, Grorud-Colvert K (2015) OCEAN. Making waves: The science and politics of ocean protection. Science 350:382–383

McLean, M. et al., 2016. Local Stressors, Resilience, and Shifting Baselines on Coral Reefs. PloS one, 11(11)

Micronesia Challenge FlipChart:

https://www.dropbox.com/sh/cdpupit4x04sjri/AABO7VmL81ShmOZIGDZlz00fa?dl=0

Micronesia Conservation Trust (2016). Strategic Action Plan 2016-2018

Micronesia Conservation Trust Policy and Operations Manual

Morse W, Andersson J, Mackenzie T (2006) Initial responses of carbonate rich shelf sediments to rising atmospheric CO2 and "ocean acidification":Roleof high Mg-calcites. Geochim Cosmochim Acta 79:5814–5830.

Nagelkerken I, Connell SD (2015) Global alteration of ocean ecosystem functioning due to increasing human CO2 emissions. Proc Natl Acad Sci USA 112:13272–13277.

National Oceanic Atmospheric Administration (2016). What is nutrient pollution? Retrieved from: <a href="http://oceanservice.noaa.gov/facts/nutpollution.html">http://oceanservice.noaa.gov/facts/nutpollution.html</a>

Pacific Islands Forum Fisheries Agency, Catch and Catch Values of WCPO Fisheries by Waters and Fleet, 2016, -Website: <a href="https://www.ffa.int/node/1877">https://www.ffa.int/node/1877</a>

Pratchett MS et al (2011) In: JD Bell, JE Johnson and AJ Hobday (eds) Vulnerability of Tropical Pacific Fisheries and Aquaculture to Climate Change. Secretariat of the Pacific Community, Noumea, New Caledonia.

Roberts CM, Hawkins JP (2012) Establishment of fish stock recovery areas (European Parliament, Brussels, Belgium), IP/B/PECH/IC/2012-053

Roberts CM, et al. (2010) Guidance on the size and spacing of Marine Protected Areas in England (Natural England, Peterborough, UK), Commissioned Report NECR037

Roberts et al. (2017). Marine reserves can mitigate and promote adaptation to climate change (<a href="https://www.pnas.org/cgi/doi/10.1073/pnas.1701262114">www.pnas.org/cgi/doi/10.1073/pnas.1701262114</a>)

Richmond, Kostka, Idechong (2009). Reef Ecology and Conservation

Summary Analysis of Key Indicators from the FSM 2010 Census, FSM Office of Statistics, Budget, Overseas Development Assistance and Compact, 2010